
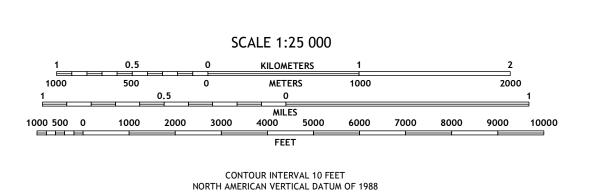


-162.2500°

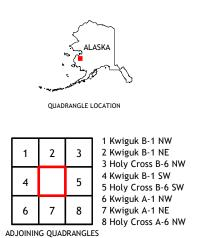


XK

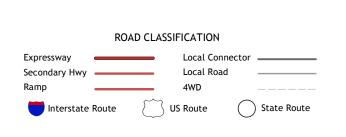
Grid Zone Designatio 3V



This map was produced to conform with the National Geospatial Program US Topo Product Standard, 2011. A metadata file associated with this product is draft version 0.6.17



ADJOINING QUADRANGLES





-162.0000° 02.2300