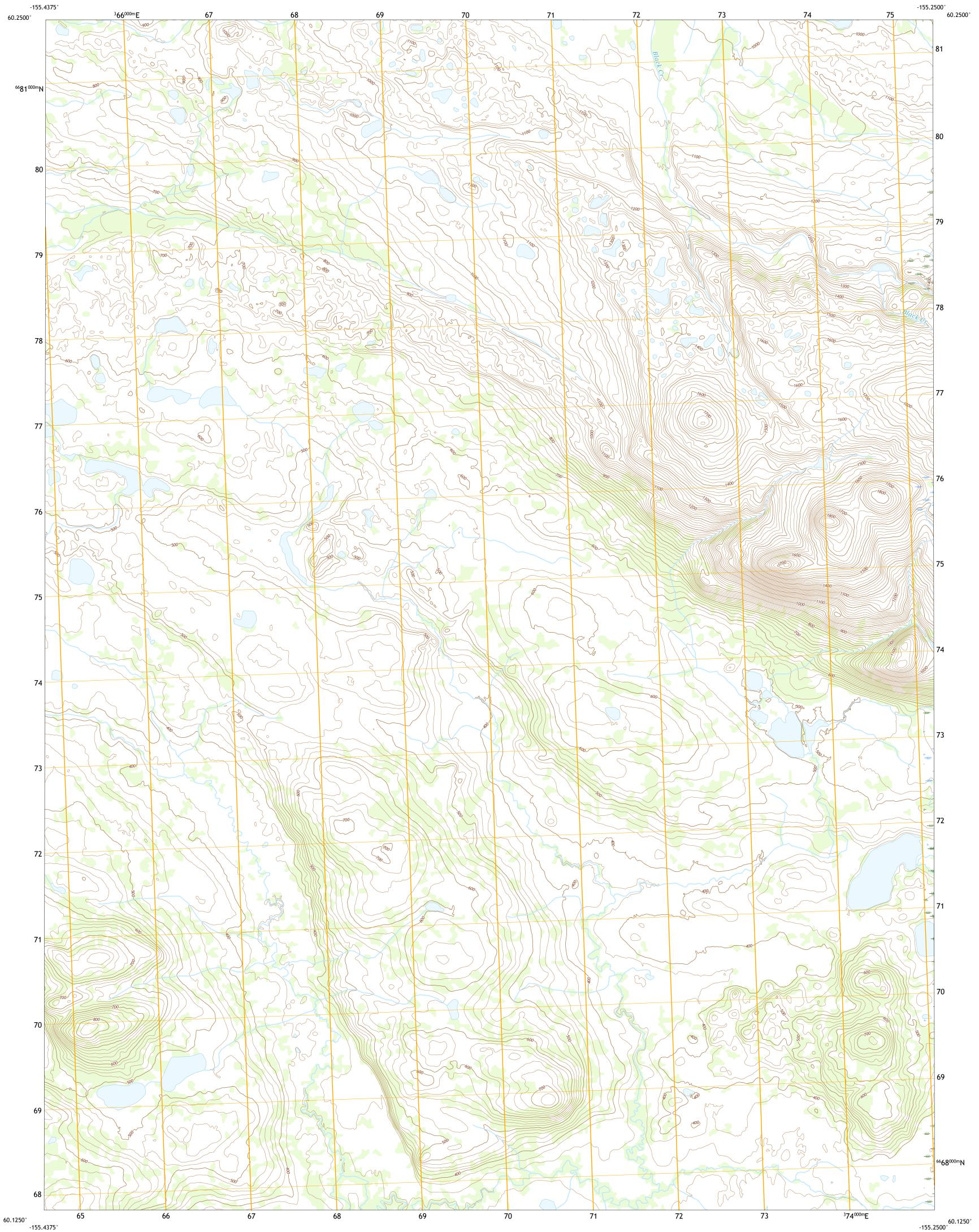
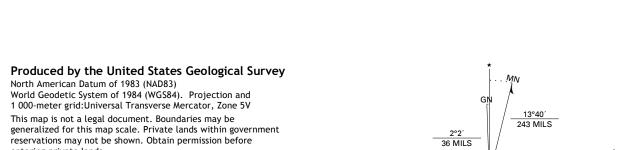


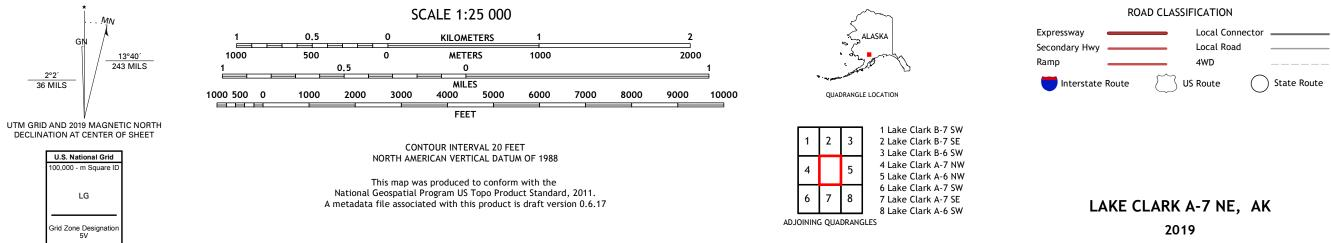


LAKE CLARK A-7 NE QUADRANGLE ALASKA - LAKE AND PENINSULA BOROUGH 7.5-MINUTE SERIES





Imagery......SPOT, © September 2010 Roads......SPOT, © September 2010 Roads.......GNIS, Not Available Hydrography......SNIS, Not Available Hydrography Dataset, 2002 - 2016 Contours.....National Hydrography Dataset, 2002 - 2016 Contours.....National Elevation Dataset, 2018 Boundaries......Multiple sources; see metadata file 2017 - 2018 Public Land Survey System.......BLM, 2008 Wetlands......BLM, 2008



-155.4375°

entering private lands.