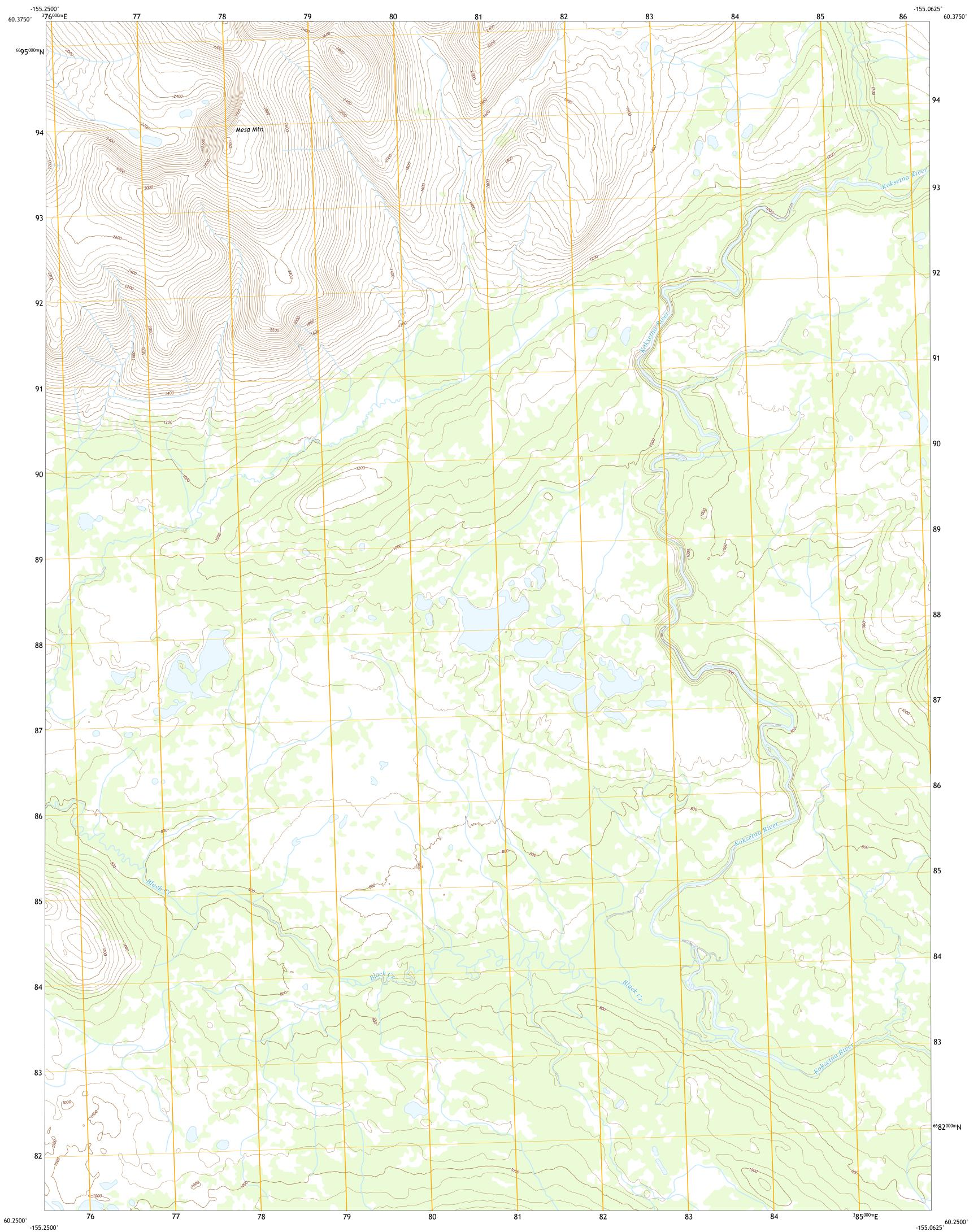
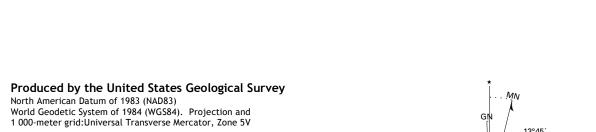





LAKE CLARK B-6 SW QUADRANGLE ALASKA - LAKE AND PENINSULA BOROUGH 7.5-MINUTE SERIES





This map is not a legal document. Boundaries may be generalized for this map scale. Private lands within government reservations may not be shown. Obtain permission before entering private lands.

Imagery......SPOT, © September 2010 Roads.......SPOT, © September 2010 Roads.......GNIS, Not Available Hydrography.......SANS, Not Available Hydrography Dataset, 2002 - 2016 Contours.....National Hydrography Dataset, 2002 - 2016 Contours.....National Elevation Dataset, 2018 Boundaries......Multiple sources; see metadata file 2017 - 2018 Public Land Survey System.......BLM, 2008 Wetlands......BLM, 2008



-155.2500°