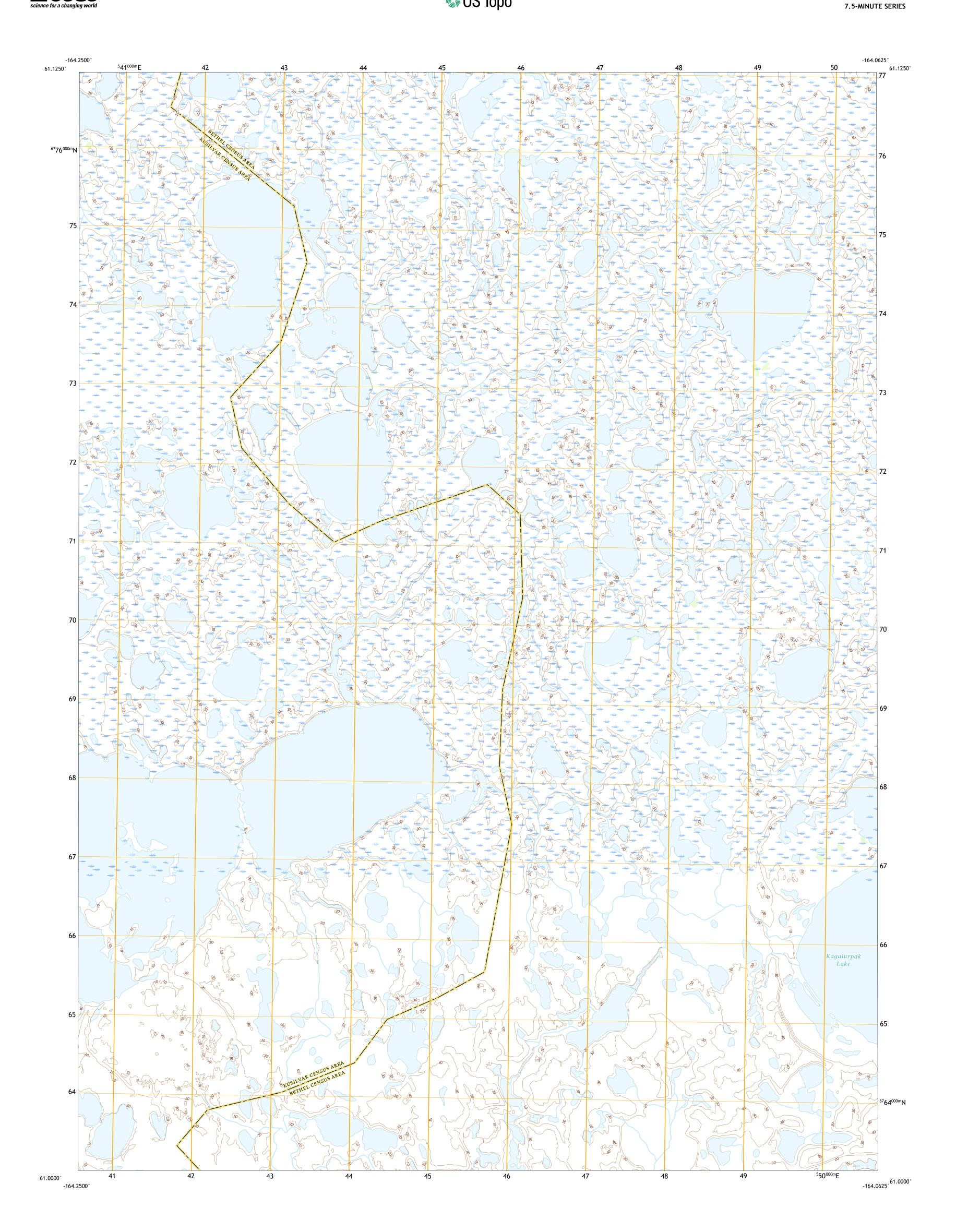


U.S. DEPARTMENT OF THE INTERIOR U.S. GEOLOGICAL SURVEY

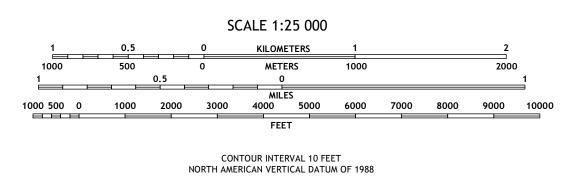




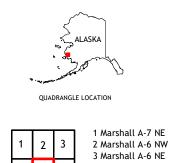


WH

Grid Zone Designat 3V



This map was produced to conform with the National Geospatial Program US Topo Product Standard, 2011. A metadata file associated with this product is draft version 0.6.17



ADJOINING QUADRANGLES

4 Marshall A-7 SE 5 Marshall A-6 SE

6 Baird Inlet D-7 NE 7 Baird Inlet D-6 NW 8 Baird Inlet D-6 NE

