
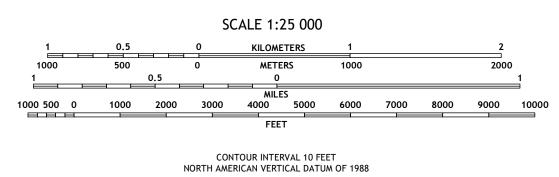


Produced by the United States Geological Survey

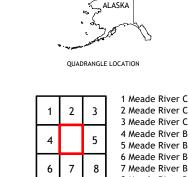


ED

Grid Zone Designat 4W



This map was produced to conform with the National Geospatial Program US Topo Product Standard, 2011. A metadata file associated with this product is draft version 0.6.17



ADJOINING QUADRANGLES

ROAD CLASSIFICATION

US Route

Secondary Hwy

Interstate Route

Ramp

Local Road

4WD