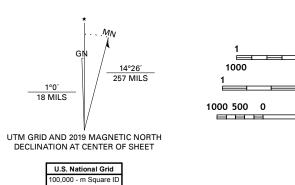
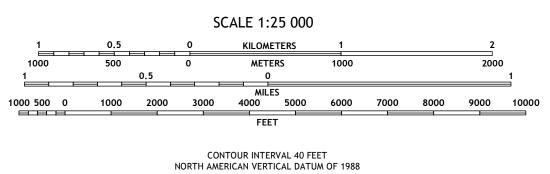


63.3750°

-154.2500°

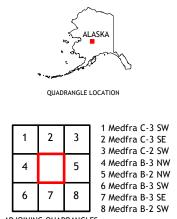


Grid Zone Designation

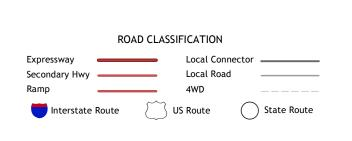


This map was produced to conform with the National Geospatial Program US Topo Product Standard, 2011. A metadata file associated with this product is draft version 0.6.17

43



ADJOINING QUADRANGLES





-154.0000°`