


58.0000°



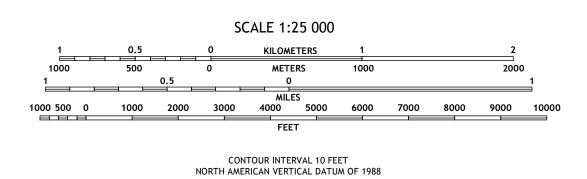
EK

Grid Zone Designation

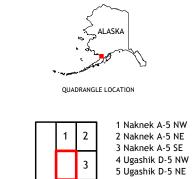
81

82

83



This map was produced to conform with the National Geospatial Program US Topo Product Standard, 2011. A metadata file associated with this product is draft version 0.6.17 85



ADJOINING QUADRANGLES

