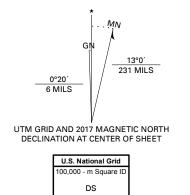
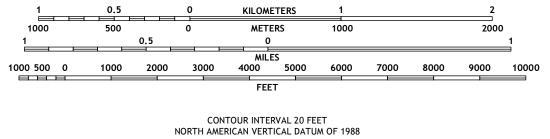




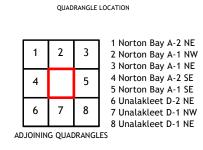
Produced by the United States Geological Survey
North American Datum of 1983 (NAD83)
World Geodetic System of 1984 (WGS84). Projection and
1 000-meter grid:Universal Transverse Mercator, Zone 4W\4V



DR



SCALE 1:25 000



ROAD CLASSIFICATION

US Route

Secondary Hwy

Interstate Route

Ramp

Local Connector _____

State Route

Local Road

4WD