


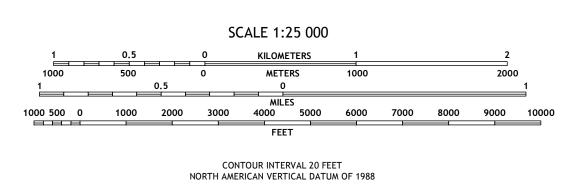
-160.5000°



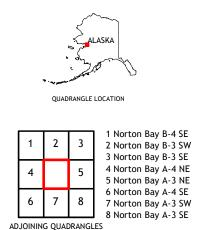
DS

Grid Zone Designat 4W

31



This map was produced to conform with the National Geospatial Program US Topo Product Standard, 2011. A metadata file associated with this product is draft version 0.6.17



ADJOINING QUADRANGLES



-160.2500°