




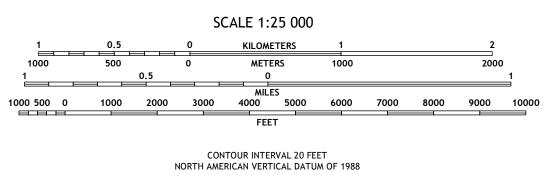
Produced by the United States Geological Survey

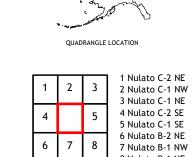
North American Datum of 1983 (NAD83) World Geodetic System of 1984 (WGS84). Projection and 1 000-meter grid:Universal Transverse Mercator, Zone 4W



FS

Grid Zone Designation
4W







NULATO C-1 SW, AK

2019