


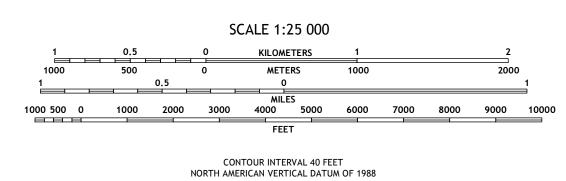


Produced by the United States Geological Survey

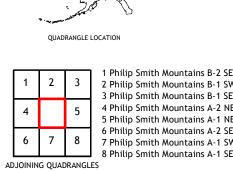


VA

Grid Zone Designat 6W



This map was produced to conform with the National Geospatial Program US Topo Product Standard, 2011. A metadata file associated with this product is draft version 0.6.17



ROAD CLASSIFICATION

US Route

Secondary Hwy

Interstate Route

Ramp

Local Connector _____

State Route

Local Road

4WD