
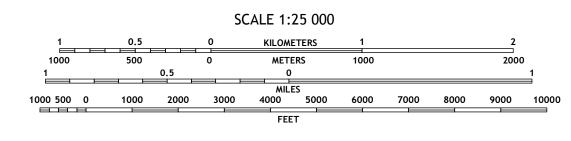


Imagery.... Roads..... Names..... Hydrography..... Contours......MultipleFWS National Wetlands Inventory Not Available

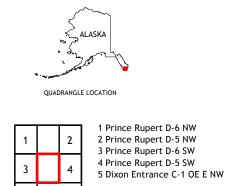


UA

Grid Zone Designation



CONTOURS NOT PRESENT BECAUSE AVAILABLE ELEVATION DATA DO NOT MEET ACCURACY REQUIREMENTS This map was produced to conform with the National Geospatial Program US Topo Product Standard, 2011. A metadata file associated with this product is draft version 0.6.17



ADJOINING QUADRANGLES



PRINCE RUPERT D-6 SE, AK 2018