
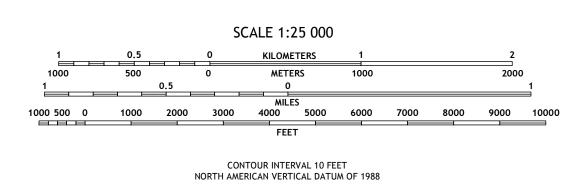


-154.7500°

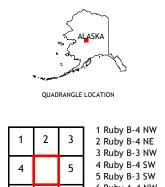


MM

Grid Zone Designation



This map was produced to conform with the National Geospatial Program US Topo Product Standard, 2011. A metadata file associated with this product is draft version 0.6.17



ADJOINING QUADRANGLES

6 Ruby A-4 NW 7 Ruby A-4 NE 8 Ruby A-3 NW



-154.5000°