


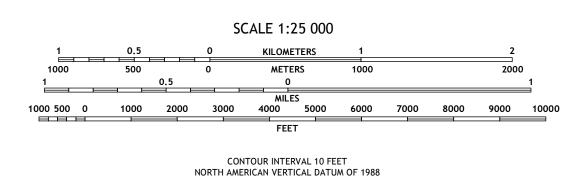
 -160.8750°



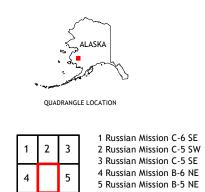
CP

03

02



This map was produced to conform with the National Geospatial Program US Topo Product Standard, 2011. A metadata file associated with this product is draft version 0.6.17



ADJOINING QUADRANGLES

6 Russian Mission B-6 SE 7 Russian Mission B-5 SW 8 Russian Mission B-5 SE



-160.6875°