
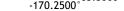




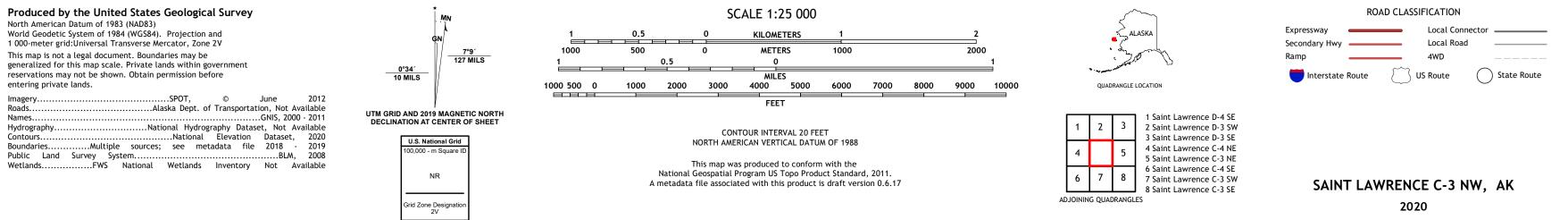
SAINT LAWRENCE C-3 NW QUADRANGLE ALASKA - NOME CENSUS AREA 7.5-MINUTE SERIES



-170.5000°



North American Datum of 1983 (NAD83) World Geodetic System of 1984 (WGS84). Projection and 1 000-meter grid:Universal Transverse Mercator, Zone 2V This map is not a legal document. Boundaries may be generalized for this map scale. Private lands within government reservations may not be shown. Obtain permission before entering private lands. Imagery......SPOT, © June 2012 Roads......GNIS, 2000 - 2011 Hydrography......National Hydrography Dataset, Not Available Contours.....National Elevation Dataset, 2020 Boundaries......Multiple sources; see metadata file 2018 - 2019 Public Land Survey System......BLM, 2008 Wetlands.....FWS National Wetlands Inventory Not Available



2 NSN. 7 6 4 3 0 1 6 3 4 8 9 9 5 NGA REF NO. US GSX25 K 3 4 4 2