


Produced by the United States Geological Survey North American Datum of 1983 (NAD83)

World Geodetic System of 1984 (WGS84). Projection and 1 000-meter grid:Universal Transverse Mercator, Zone 6V

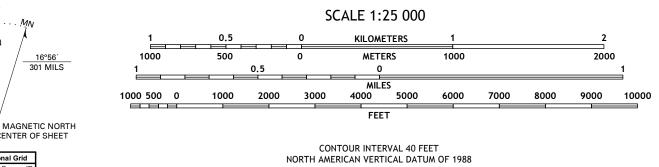
This map is not a legal document. Boundaries may be generalized for this map scale. Private lands within government reservations may not be shown. Obtain permission before entering private lands.

....SPOT, © September 2010 - July 2011

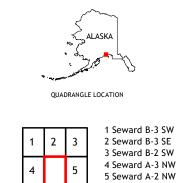


VM

Grid Zone Designati 6V



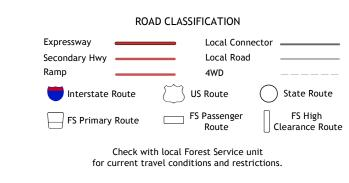
This map was produced to conform with the National Geospatial Program US Topo Product Standard, 2011. A metadata file associated with this product is draft version 0.6.17



ADJOINING QUADRANGLES

6 Seward A-3 SW 7 Seward A-3 SE 8 Seward A-2 SW

2000



SEWARD A-3 NE, AK 2018