




World Geodetic System of 1984 (WGS84). Projection and 1 000-meter grid:Universal Transverse Mercator, Zone 6V

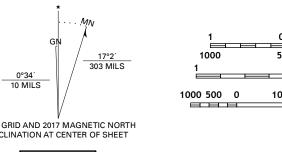
This map is not a legal document. Boundaries may be generalized for this map scale. Private lands within government reservations may not be shown. Obtain permission before entering private lands.

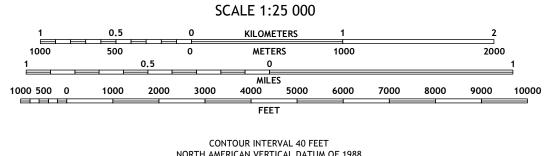
....SPOT, © September 2010 - July 2011 



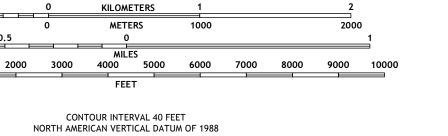
VN

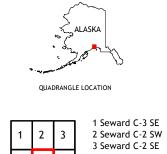
VM





This map was produced to conform with the National Geospatial Program US Topo Product Standard, 2011. A metadata file associated with this product is draft version 0.6.17



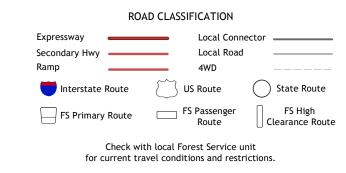


ADJOINING QUADRANGLES

4 Seward B-3 NE 5 Seward B-2 NE

6 Seward B-3 SE 7 Seward B-2 SW

8 Seward B-2 SE



SEWARD B-2 NW, AK 2018

