




SEWARD C-3 SE QUADRANGLE ALASKA - VALDEZ-CORDOVA CENSUS AREA 7.5-MINUTE SERIES

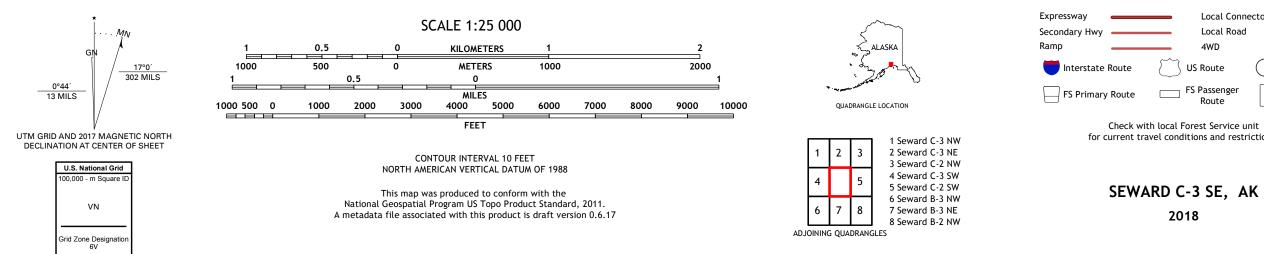


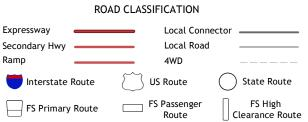
-147.9375°

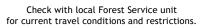
Produced by the United States Geological Survey North American Datum of 1983 (NAD83) World Geodetic System of 1984 (WGS84). Projection and 1 000-meter grid:Universal Transverse Mercator, Zone 6V

This map is not a legal document. Boundaries may be generalized for this map scale. Private lands within government reservations may not be shown. Obtain permission before entering private lands.

Imagery......SPOT, © September 2010 - July 2011 Roads.....Alaska Dept. of Transportation, 2017 Roads within US Forest Service Lands......FSTopo Data with limited Forest Service updates, 2017 Names......GNIS, Not Available Hydrography.....National Hydrography Dataset, 2006 - 2018 Contours.....Multiple sources; see metadata file 2016 - 2017 Public Land Survey System......BLM, 2008 Wetlands......BLM, 2008







2018