




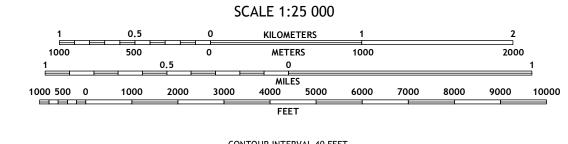
This map is not a legal document. Boundaries may be generalized for this map scale. Private lands within government reservations may not be shown. Obtain permission before entering private lands.

Wetlands

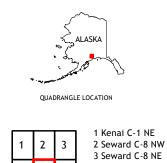


UN

Grid Zone Designati 6V



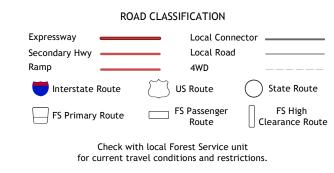
CONTOUR INTERVAL 40 FEET NORTH AMERICAN VERTICAL DATUM OF 1988 This map was produced to conform with the National Geospatial Program US Topo Product Standard, 2011. A metadata file associated with this product is draft version 0.6.17



ADJOINING QUADRANGLES

4 Kenai C-1 SE 5 Seward C-8 SE

6 Kenai B-1 NE 7 Seward B-8 NW 8 Seward B-8 NE



SEWARD C-8 SW, AK 2017

