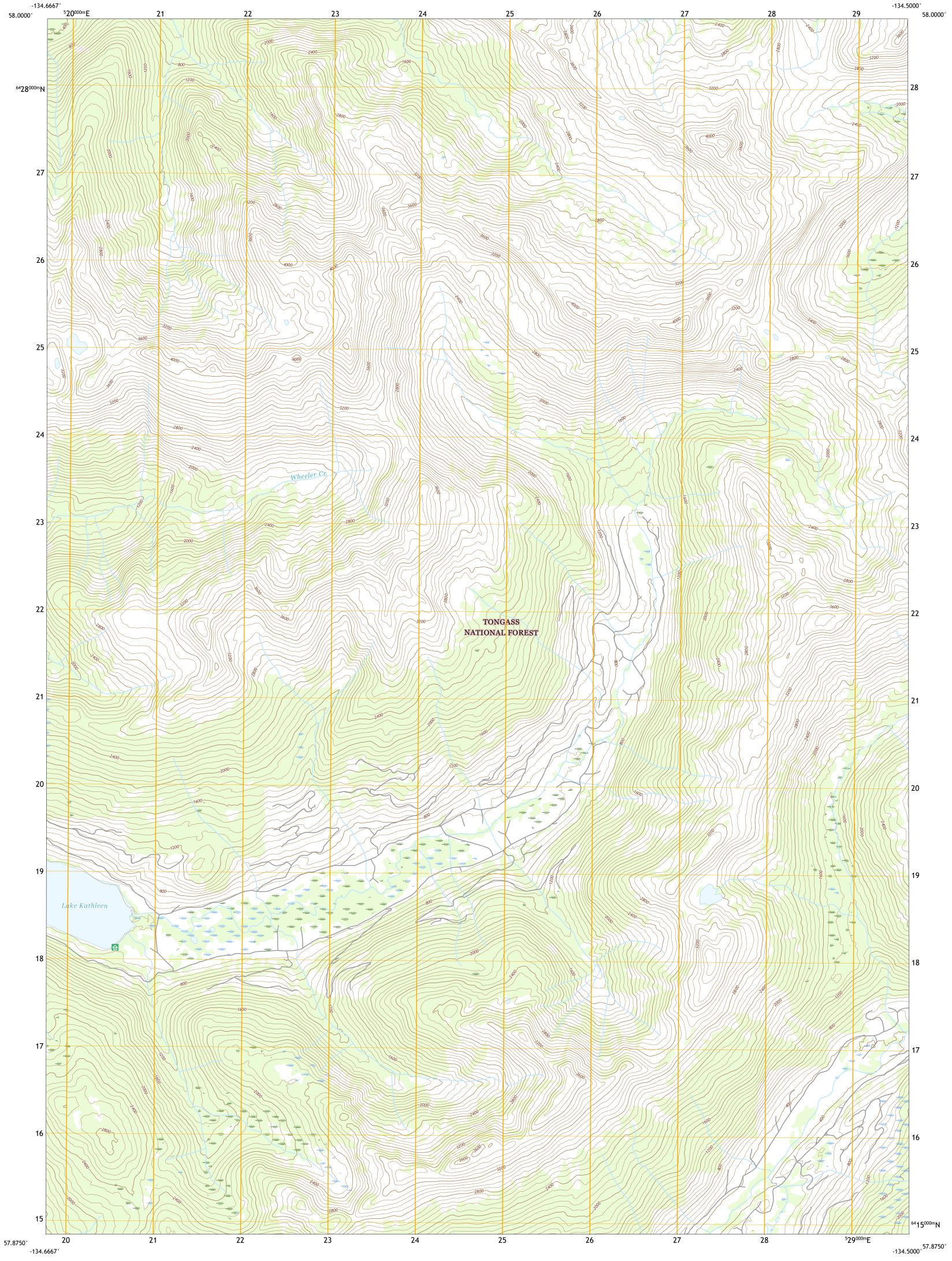




UT STRUCT

SITKA D-2 NW QUADRANGLE ALASKA - HOONAH-ANGOON CENSUS AREA 7.5-MINUTE SERIES

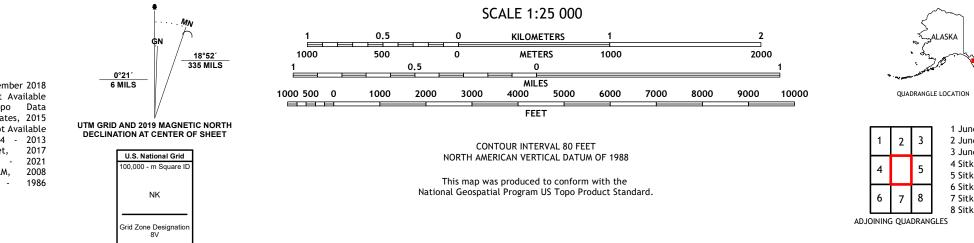


-134.6667°

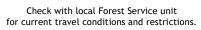
**Produced by the United States Geological Survey** North American Datum of 1983 (NAD83) World Geodetic System of 1984 (WGS84). Projection and 1 000-meter grid:Universal Transverse Mercator, Zone 8V

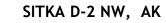
This map is not a legal document. Boundaries may be generalized for this map scale. Private lands within government reservations may not be shown. Obtain permission before entering private lands.

Imagery......SPOT, © September 2018 - September 2018 Roads.....Alaska Dept. of Transportation, Not Available Roads within US Forest Service Lands........FSTopo Data with limited Forest Service updates, 2015 Names......GNIS, Not Available Hydrography.....National Hydrography Dataset, 2004 - 2013 Contours.....National Elevation Dataset, 2017 Boundaries.....Multiple sources; see metadata file 2017 - 2021 Public Land Survey System......BLM, 2008 Wetlands......BLM, 2008









1 Juneau A-3 SE 2 Juneau A-2 SW 3 Juneau A-2 SE

4 Sitka D-3 NE 5 Sitka D-2 NE

6 Sitka D-3 SE 7 Sitka D-2 SW 8 Sitka D-2 SE

