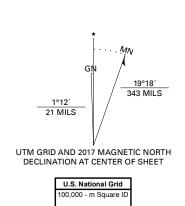
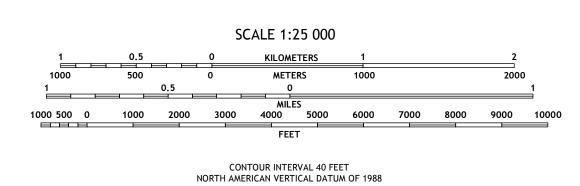


-136.5000°



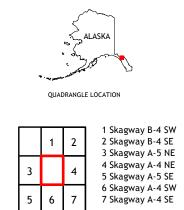
ML

Grid Zone Designation



This map was produced to conform with the National Geospatial Program US Topo Product Standard, 2011. A metadata file associated with this product is draft version 0.6.17

20



ADJOINING QUADRANGLES

22

21



<sup>4</sup>24<sup>000m</sup>E

-136.3125°

23