
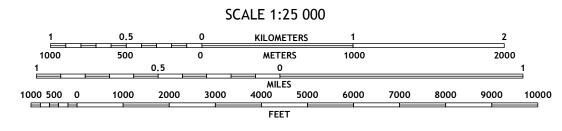


.....SPOT, © August 2013 ....Alaska Dept. of Transportation, Not Available ......GNIS, Not Available Imagery.... Roads..... Names..... 

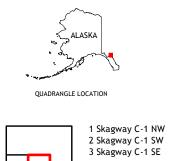


MM

Grid Zone Designation



CONTOUR INTERVAL 80 FEET NORTH AMERICAN VERTICAL DATUM OF 1988 This map was produced to conform with the National Geospatial Program US Topo Product Standard, 2011. A metadata file associated with this product is draft version 0.6.17



ADJOINING QUADRANGLES



SKAGWAY C-1 NE, AK, BC 2017