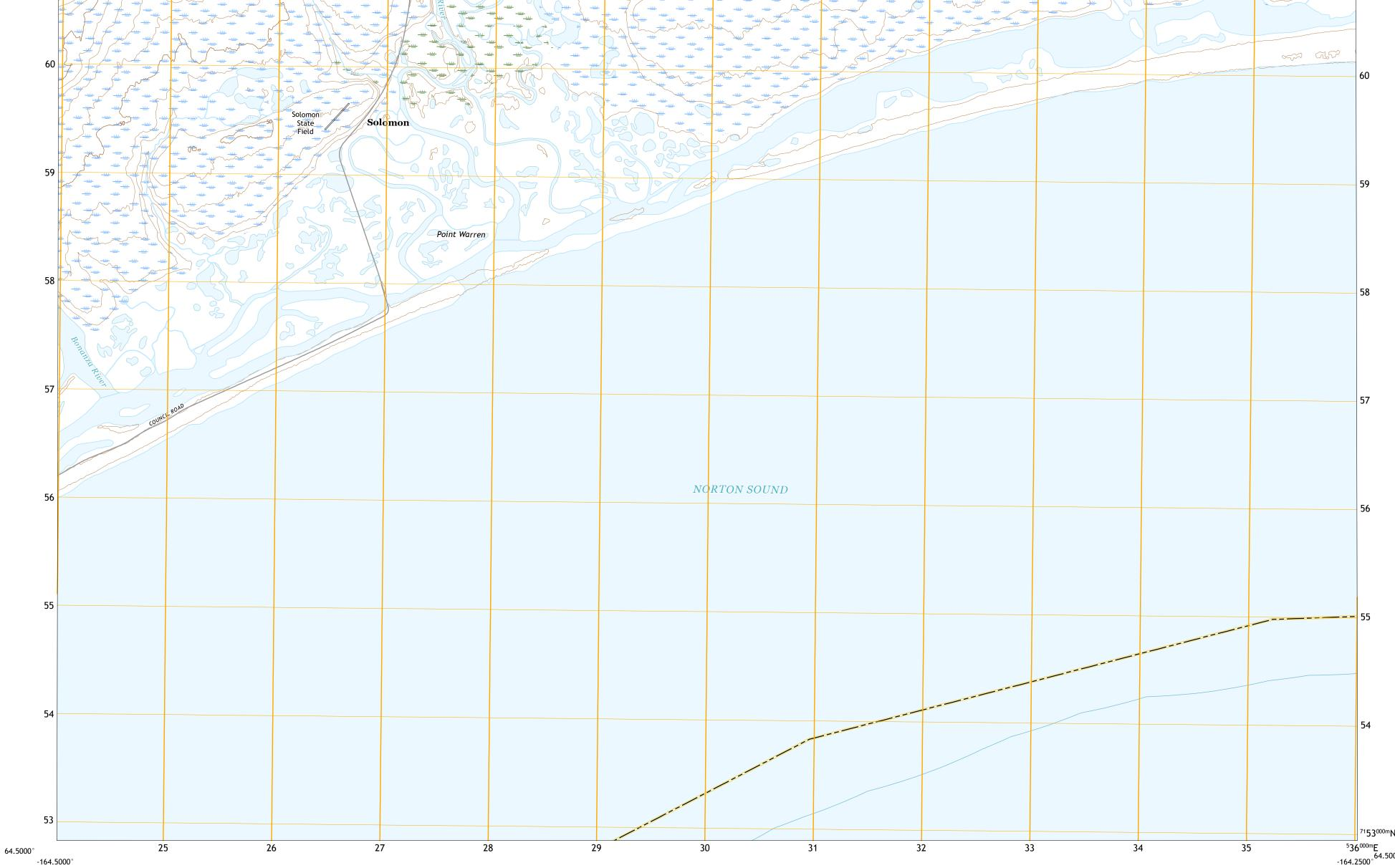



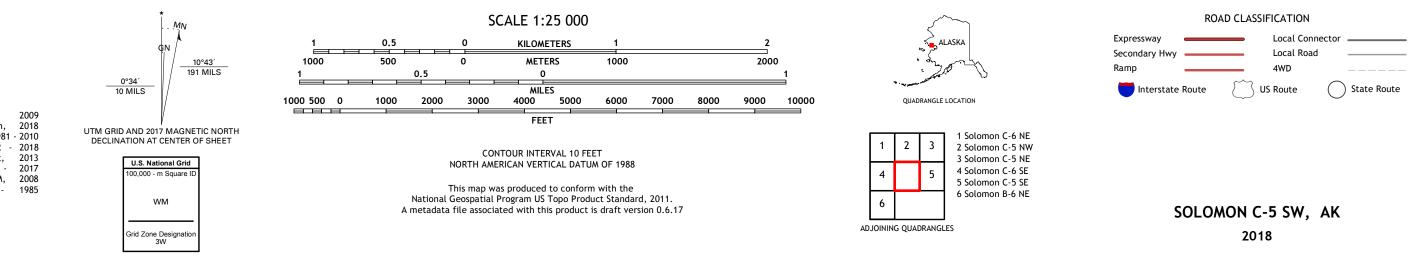


-164.50 250° <sup>5</sup> 2	000° 24 <sup>000m</sup> E	25	26	27	28		29	30	31	32	33	34	35	-164.2500° 64.62
				* 2* *									Uncle Sam Mtn	
				150						300			8 ES 2 1150	
						+++	Lees Camp						8 100 00 00 00 00 00 00 00 00 00 00 00 00	
				+									852 (300 ) 950	
<sup>00m</sup> N													8 85	66
(-		the the second s	*****	╶┈╴┈╴╧┤┤┿						200 4			<sup>1</sup> 50 500 550	
N								* * *				A A A A A A A A A A A A A A A A A A A		
					* \ # \			200						
-									+ + + + + + + + + + + + + + + + + + +	+ + + + + + + + + + + + + + + + + + +				
65		the the the												
<u>-</u>						<u>~</u> <u>~</u>								65
- -							+		≝ <u>~</u> ≝ <u>~</u> ≝ <u>~</u> ≝				¥ + + × ×	
									* * *					
				~~~~~~~~~~~~~~~~~~~~~~~~~~~~~~~~~~~~~~		<u>*</u> *		<i>₩</i>					Here we want	
								╎╪ ╎╪ ┟╪ ┟╪ ┟╪ ┟╪ ┟╪ ┟╪ ┟╪ ┟╪ ┟╪ ┟╪					¥50	*
64								* * *				<u>~</u>		64
	╡( <del>┈</del> │┈/┈/┈/					₩ <u></u> <del>-</del> - - - - - - - - - - - - - - - - - -		the set of						
TV PM			≝ <u>₩</u> <u>₩</u> <u>₩</u>									· · · · · · · · · · · · · · · · · · ·		~~~~~~~~~~~~~~~~~~~~~~~~~~~~~~~~~~~~~~
T	100-	+++	≚ <u>~</u> ₩ ₩ ₩ ₩ ₩ ₩ ₩ ₩ ₩ ₩ ₩ ₩ ₩									$\overset{=}{\longrightarrow} \overset{=}{\longrightarrow} \overset{=}$		<u> </u>
				* * * * * *				₩ ₩ ₩ ₩						₩ ₩ ₩
63 💆						UNCLE OF								
						Sold A							the	<u> </u>
				# \ \ # \ \ # \ <del>\</del> #										<u></u>
\ <u>&gt;1</u>			- He - Hornow		*			**************************************						<u> </u>
				╧╅╎╪┈┈┈				~ <u>~</u> ~~ <u>~</u>						₩ ₩ ₩
~			₩ <u>₩</u> ₩ <u>₩</u>		+						+		* * * * * *	
62								₩ <u>₩ ₩</u>						67
						╧╷ ╧┈╶┾┿(╧(	* * * * * * * * *							62
, , ,							╾ ╼ ┥ ╼ ┥ ╼ ┥ ╼ ┥ ┶				<u>/</u>		≝≝ <sup>™</sup> ₩ <sup>™</sup> ≝ <sup>™</sup>	
<u> </u>						╧┷┈╧┥┝		* * * \* * ~ * *						~~~
A F						≝┈╱┈╨╎╴								<u> </u>
61						≝ ( <u>₩</u> ) ∖∠								¥~~~~
0 I <u>4</u>						<u>−</u> <u>₩</u> <u>₩</u> ₩ ₩ ₩		~ ~ ~ ~ ~ ~ ~ ~ ~ ~ ~ ~ ~ ~ ~ ~ ~ ~ ~		<u><u> </u></u>				61
<u>1</u>					<u> </u>	<u> </u>	<u>*</u> * <u>*</u> * <u>*</u> * <u>*</u> * <u>*</u>							
2				₩ 1,744,714		<u> </u>	+ <u></u>						₩	





Produced by the United States Geological Survey North American Datum of 1983 (NAD83) World Geodetic System of 1984 (WGS84). Projection and 1 000-meter grid:Universal Transverse Mercator, Zone 3W This map is not a legal document. Boundaries may be generalized for this map scale. Private lands within government reservations may not be shown. Obtain permission before entering private lands. Imagery.....SPOT, © August 2009 Roads.....GNIS, 1981 - 2010 Hydrography......GNIS, 1981 - 2010 Hydrography......National Hydrography Dataset, 2002 - 2018 Contours.....National Elevation Dataset, 2013 Boundaries.....Multiple sources; see metadata file 2016 - 2017 Public Land Survey System......BLM, 2008 Wetlands......BLWS National Wetlands Inventory 1970 - 1985



 $\textbf{-164.5000}^\circ$