
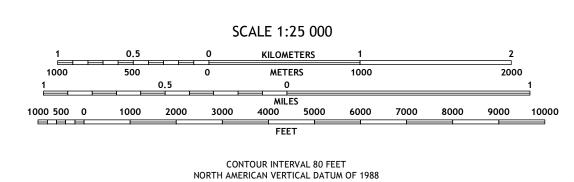


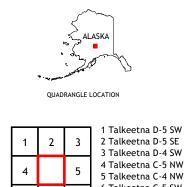
-152.2500°



Grid Zone Designation



This map was produced to conform with the National Geospatial Program US Topo Product Standard, 2011. A metadata file associated with this product is draft version 0.6.17



6 7 8 6 Talkeetna C-5 SW 7 Talkeetna C-5 SE 8 Talkeetna C-4 SW

ADJOINING QUADRANGLES

