
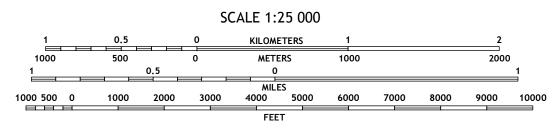


-157.6667°



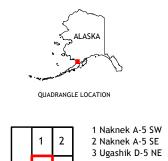
EK

Grid Zone Designation



CONTOUR INTERVAL 10 FEET
NORTH AMERICAN VERTICAL DATUM OF 1988

This map was produced to conform with the
National Geospatial Program US Topo Product Standard, 2011.
A metadata file associated with this product is draft version 0.6.17



ADJOINING QUADRANGLES

4 Ugashik D-6 SE 5 Ugashik D-5 SW

6 Ugashik D-5 SE



