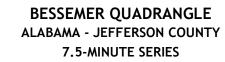
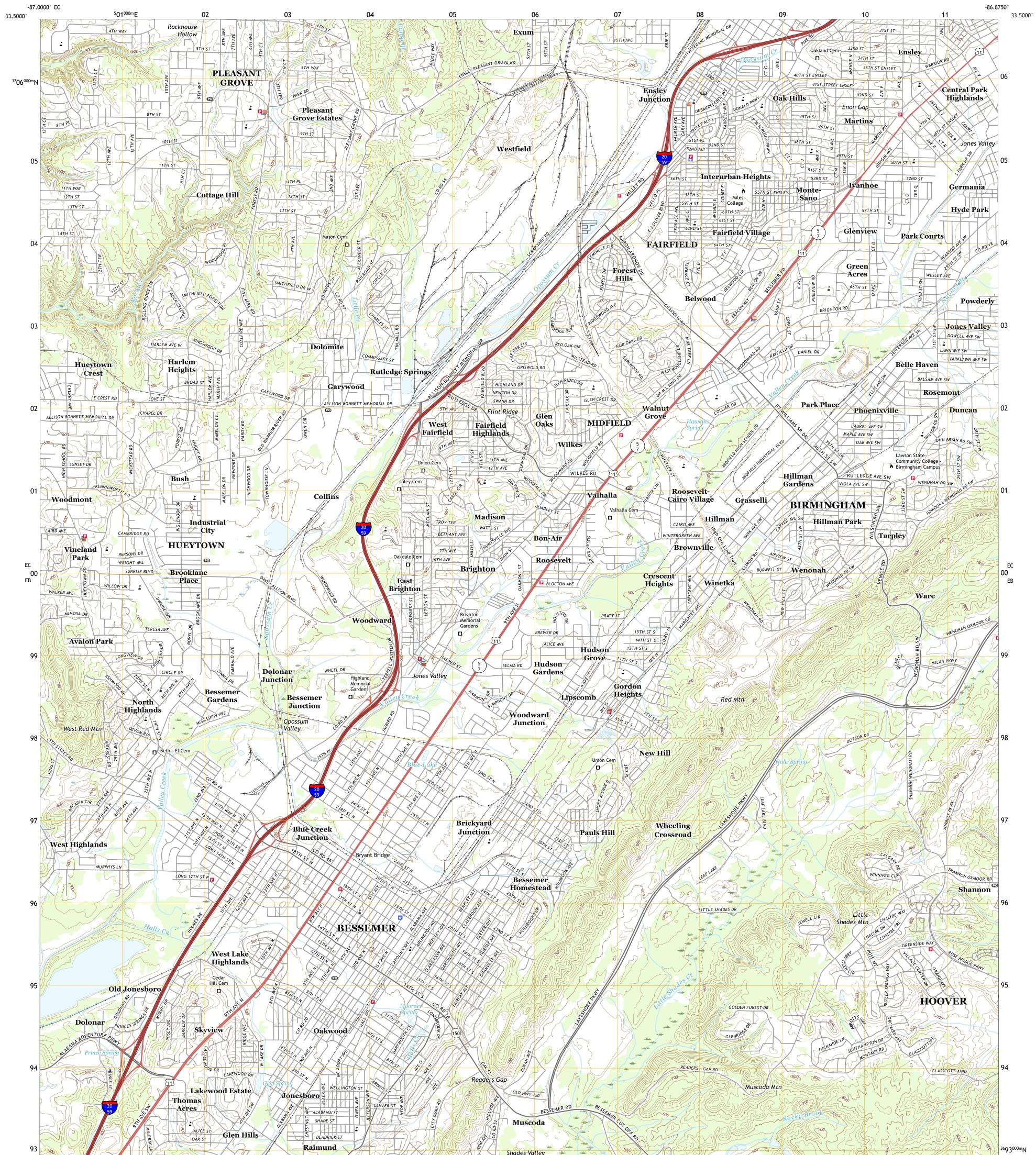



## U.S. DEPARTMENT OF THE INTERIOR U.S. GEOLOGICAL SURVEY










Produced by the United States Geological Survey North American Datum of 1983 (NAD83) World Geodetic System of 1984 (WGS84). Projection and 1 000-meter grid:Universal Transverse Mercator, Zone 165 This map is not a legal document. Boundaries may be generalized for this map scale. Private lands within government reservations may not be shown. Obtain permission before entering private lands.

...NAIP, 2019 Imagery... September Bureau, 2017 ....GNIS, 1980 - 2020 U.S. Census Roads. Names.... Hydrography..... ..National Hydrography Dataset, 2003 - 2019 .....National Elevation Dataset, 2015 - 2020 .....Nultiple sources; see metadata file 2018 - 2019 Contours.. Boundaries.... Public Land Survey System..... ...BLM, 2020 ...FWS Wetlands..... National Wetlands Inventory 1981



## NSN. 7 6 4 3 0 1 6 3 5 1 9 3 6 NGA REF NO. US GS X 2 4 K 3 5 1 2