


05

30.6250°

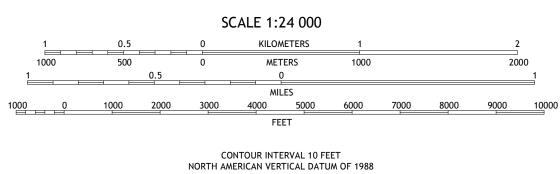
-88.0000°



DU

Grid Zone Designation

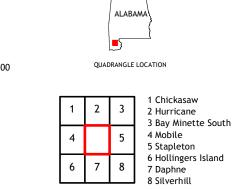
07



This map was produced to conform with the National Geospatial Program US Topo Product Standard, 2011. A metadata file associated with this product is draft version 0.6.18

10

09



ADJOINING QUADRANGLES



DAPHNE

15



30.6250°