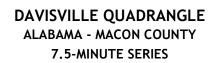
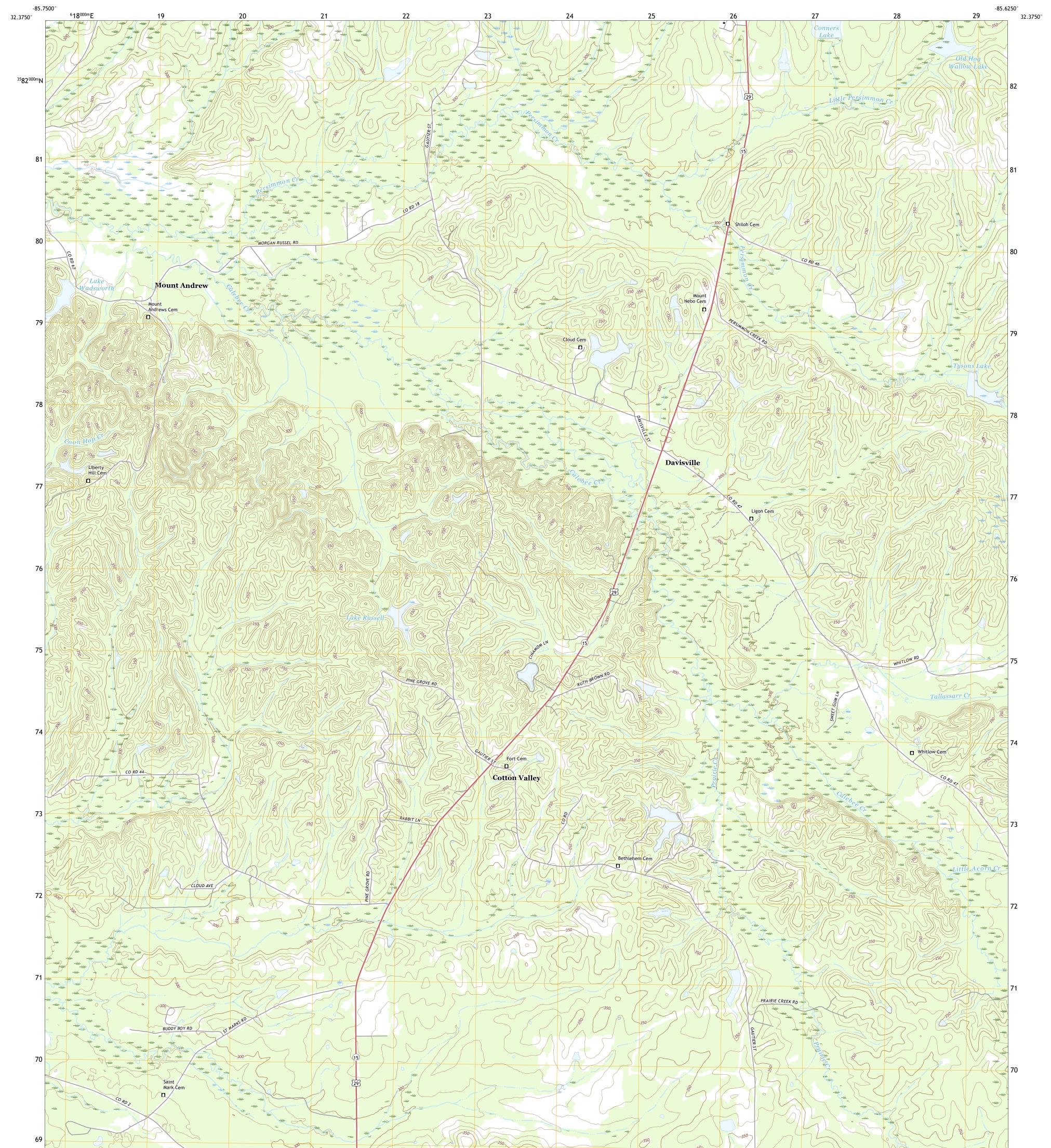


## U.S. DEPARTMENT OF THE INTERIOR U.S. GEOLOGICAL SURVEY



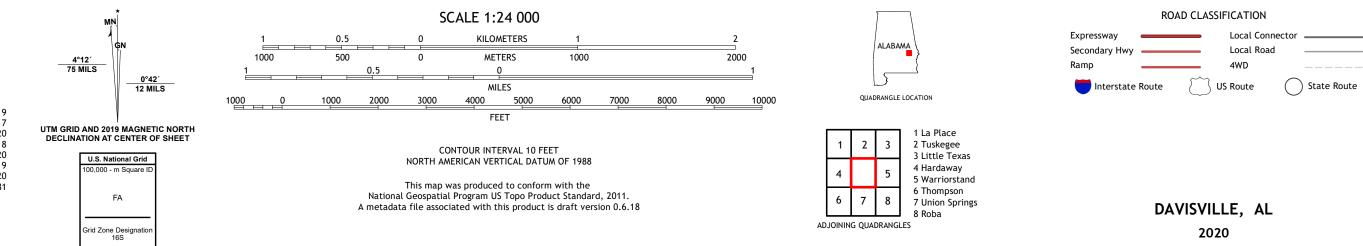






Produced by the United States Geological Survey North American Datum of 1983 (NAD83) World Geodetic System of 1984 (WGS84). Projection and 1 000-meter grid:Universal Transverse Mercator, Zone 16S This map is not a legal document. Boundaries may be generalized for this map scale. Private lands within government reservations may not be shown. Obtain permission before entering private lands.

Imagery......NAIP, September 2019 - October 2019Roads......U.S.CensusNames.......GNIS, 1980 - 2020Hydrography.....NationalHydrography Dataset, 2000 - 2018Contours.....NationalElevationBoundaries.....Multiplesources; seePublicLandSurveySystem......BLM, 2020Wetlands.....FWSNationalWetlandsInventory1981



## NSN. 7 6 4 3 0 1 6 3 5 2 0 8 6 NGA REF NO. US GS X 2 4 K 1 1 4 5 7