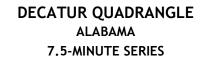
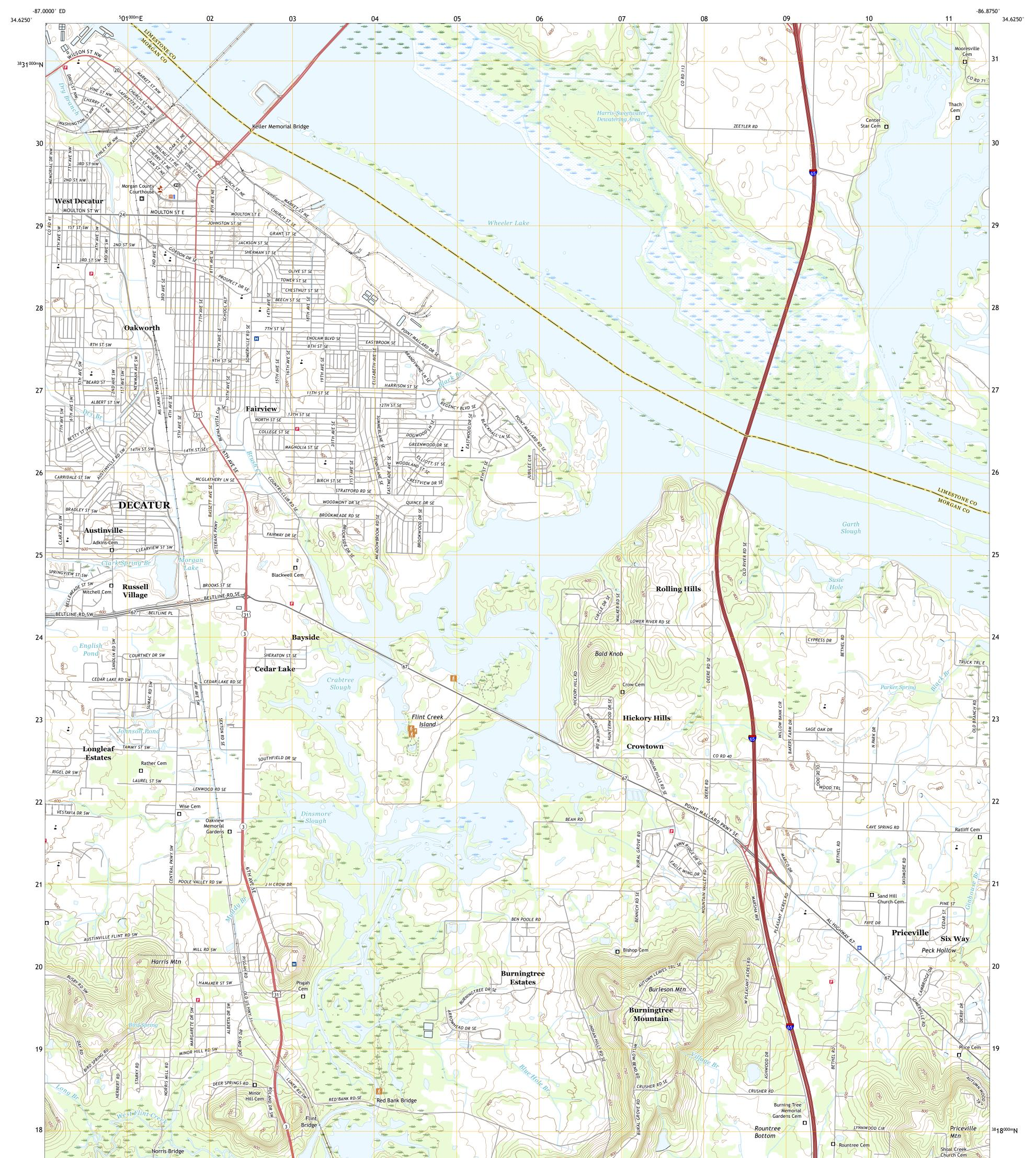


## U.S. DEPARTMENT OF THE INTERIOR U.S. GEOLOGICAL SURVEY



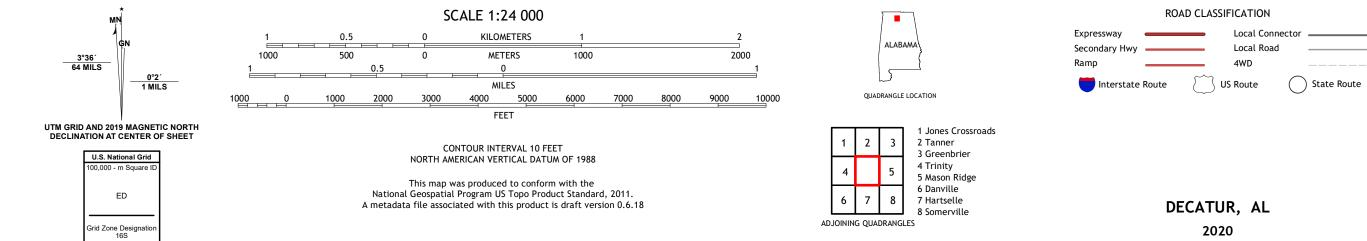






Produced by the United States Geological Survey North American Datum of 1983 (NAD83) World Geodetic System of 1984 (WGS84). Projection and 1 000-meter grid:Universal Transverse Mercator, Zone 165 This map is not a legal document. Boundaries may be generalized for this map scale. Private lands within government reservations may not be shown. Obtain permission before entering private lands.

eptember 2019 Bureau, 2017 .....GNIS, 1980 - 2020 Imagery.... Roads..... ...NAIP, September U.S. Census Names.... Hydrography..... Contours...... Boundaries..... Public Land Survey System..... Wetlands......FWS Natio ....BLM, 2020 Wetlands Wetlands..... National Inventory 1981



## NSN. 7 6 4 3 0 1 6 3 5 2 0 8 8 NGA REF NO. US GSX 2 4 K 1 1 6 5 4