

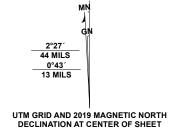


National

Wetlands

North American Datum of 1983 (NAD83) World Geodetic System of 1984 (WGS84). Projection and 1 000-meter grid:Universal Transverse Mercator, Zone 16S

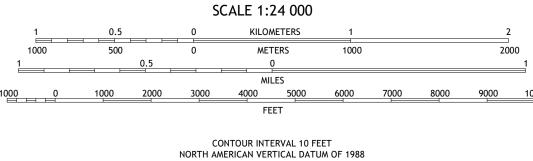
Public Land Survey System..... Wetlands......FWS



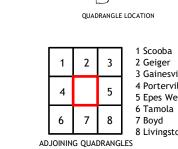
U.S. National Grid 100,000 - m Square ID

СВ

Grid Zone Designation



This map was produced to conform with the National Geospatial Program US Topo Product Standard, 2011. A metadata file associated with this product is draft version 0.6.18



Secondary Hwy -

Interstate Route

Local Connector _____

State Route

Local Road

4WD

US Route