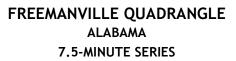
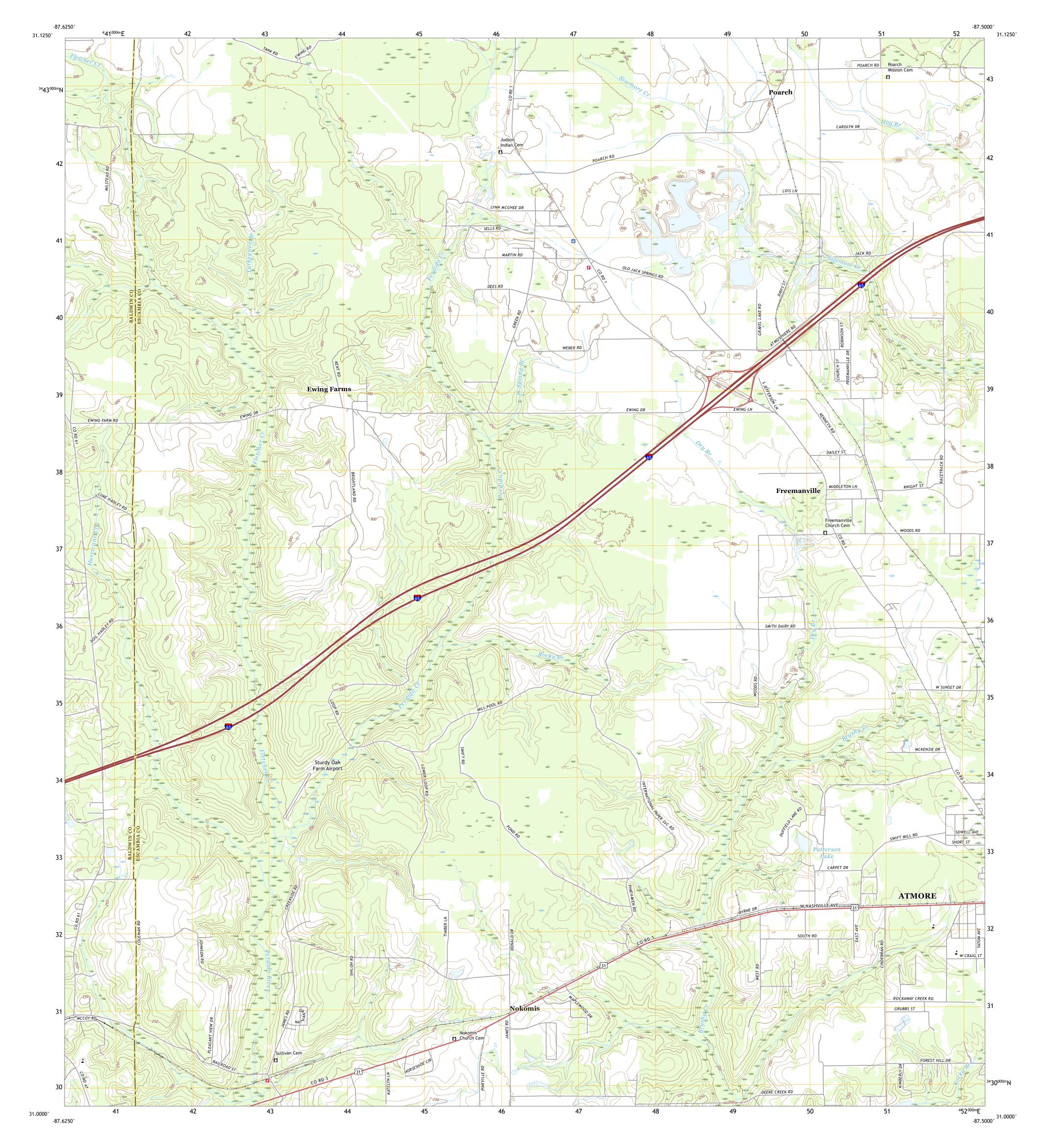


U.S. DEPARTMENT OF THE INTERIOR U.S. GEOLOGICAL SURVEY

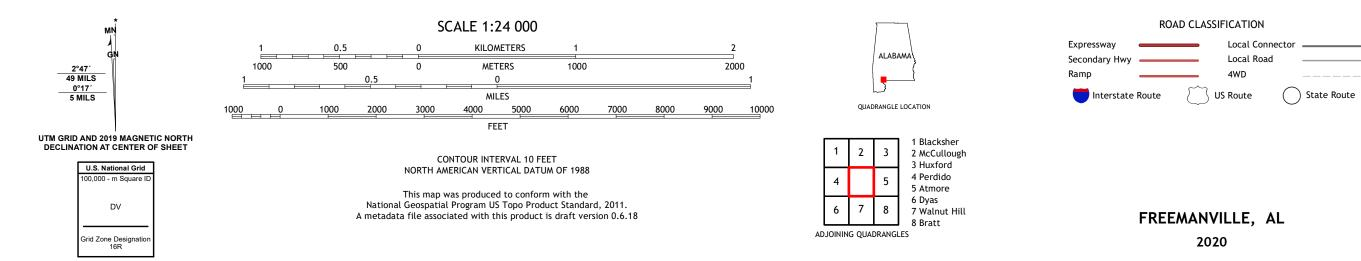






Produced by the United States Geological Survey North American Datum of 1983 (NAD83) World Geodetic System of 1984 (WGS84). Projection and 1 000-meter grid:Universal Transverse Mercator, Zone 16R This map is not a legal document. Boundaries may be generalized for this map scale. Private lands within government reservations may not be shown. Obtain permission before entering private lands.

Imagery	NAIP,	November	2019
Roads	U.S. Census	Bureau,	2017
Names		GNIS, 1980	2020
HydrographyNation	al Hydrography D	ataset, 2002 -	2019
Contours	National Elevation	Dataset, 2016 -	2020
BoundariesMultiple sources;	see metadata	file 2018 -	2019
Public Land Survey System		BLM,	2020
WetlandsFWS National W	/etlands Invento	ry 1979 -	2004



NSN. 7 6 4 3 0 1 6 3 5 2 1 7 1 NGA REF NO. USGSX24 K 1 6 3 7 0