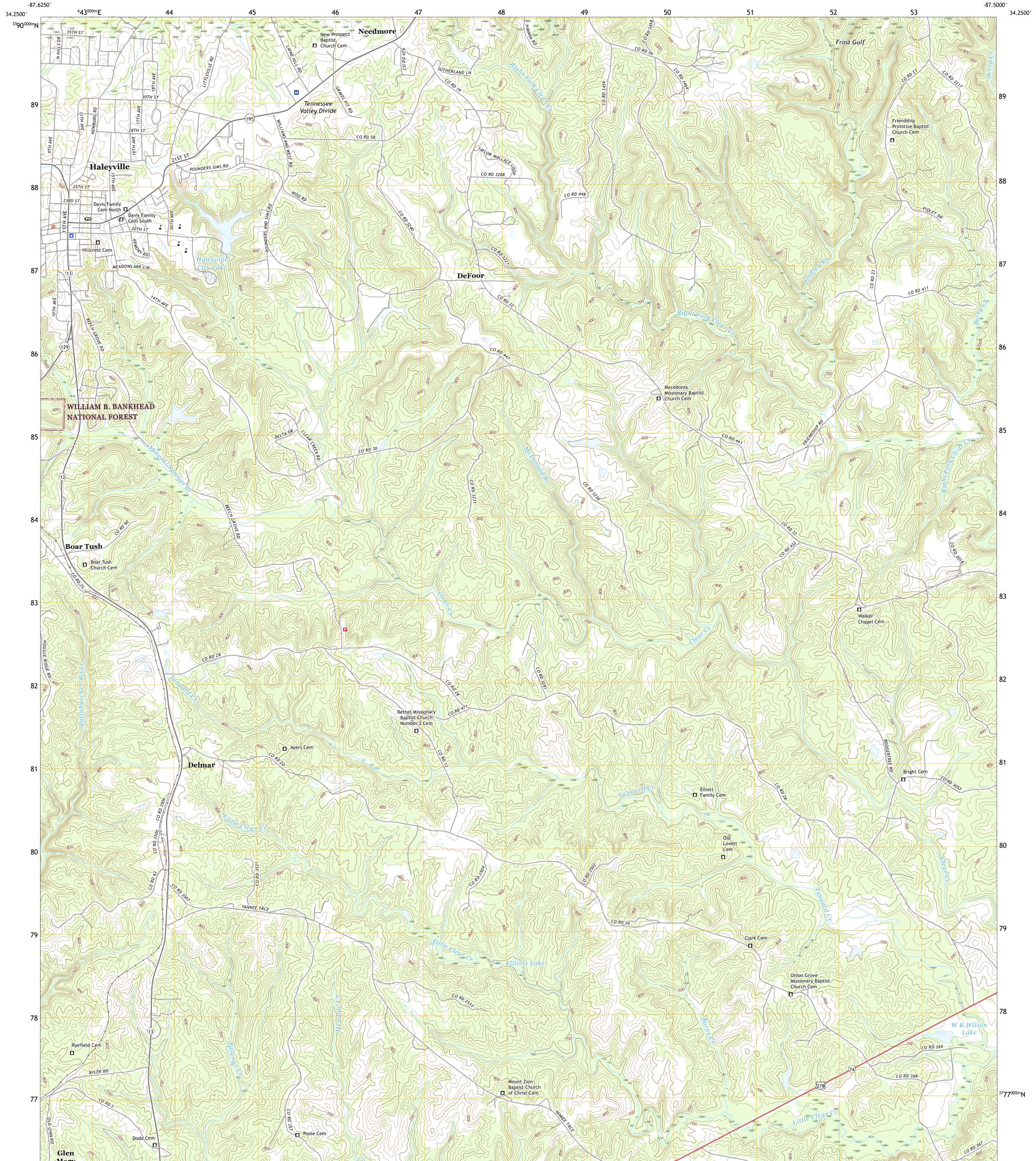


## U.S. DEPARTMENT OF THE INTERIOR U.S. GEOLOGICAL SURVEY



UTS STRIKE

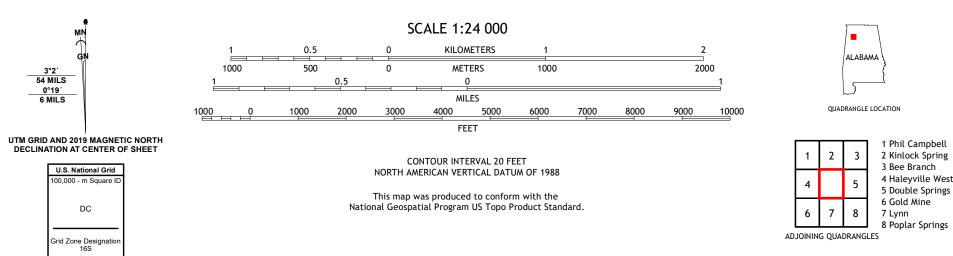
HALEYVILLE EAST QUADRANGLE ALABAMA - WINSTON COUNTY 7.5-MINUTE SERIES

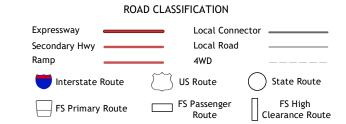




Produced by the United States Geological Survey North American Datum of 1983 (NAD83) World Geodetic System of 1984 (WGS84). Projection and 1 000-meter grid:Universal Transverse Mercator, Zone 16S This map is not a legal document. Boundaries may be generalized for this map scale. Private lands within government reservations may not be shown. Obtain permission before entering private lands.

Imagery	NAIP,	October	2019
Roads	U.S. Census	Bureau,	2017
Names		GNIS, 1980	- 2020
HydrographyNation	nal Hydrography D	ataset, 1899 -	2019
Contours	.National Elevat	ion Dataset,	2020
BoundariesMultiple sources;	see metadata	file 2018 -	2019
Public Land Survey System		BLM,	2020
WetlandsFWS National	Wetlands	Inventory	1981







1 Phil Campbell

2 Kinlock Spring

3 Bee Branch 4 Haleyville West 5 Double Springs

6 Gold Mine

## HALEYVILLE EAST, AL

2021