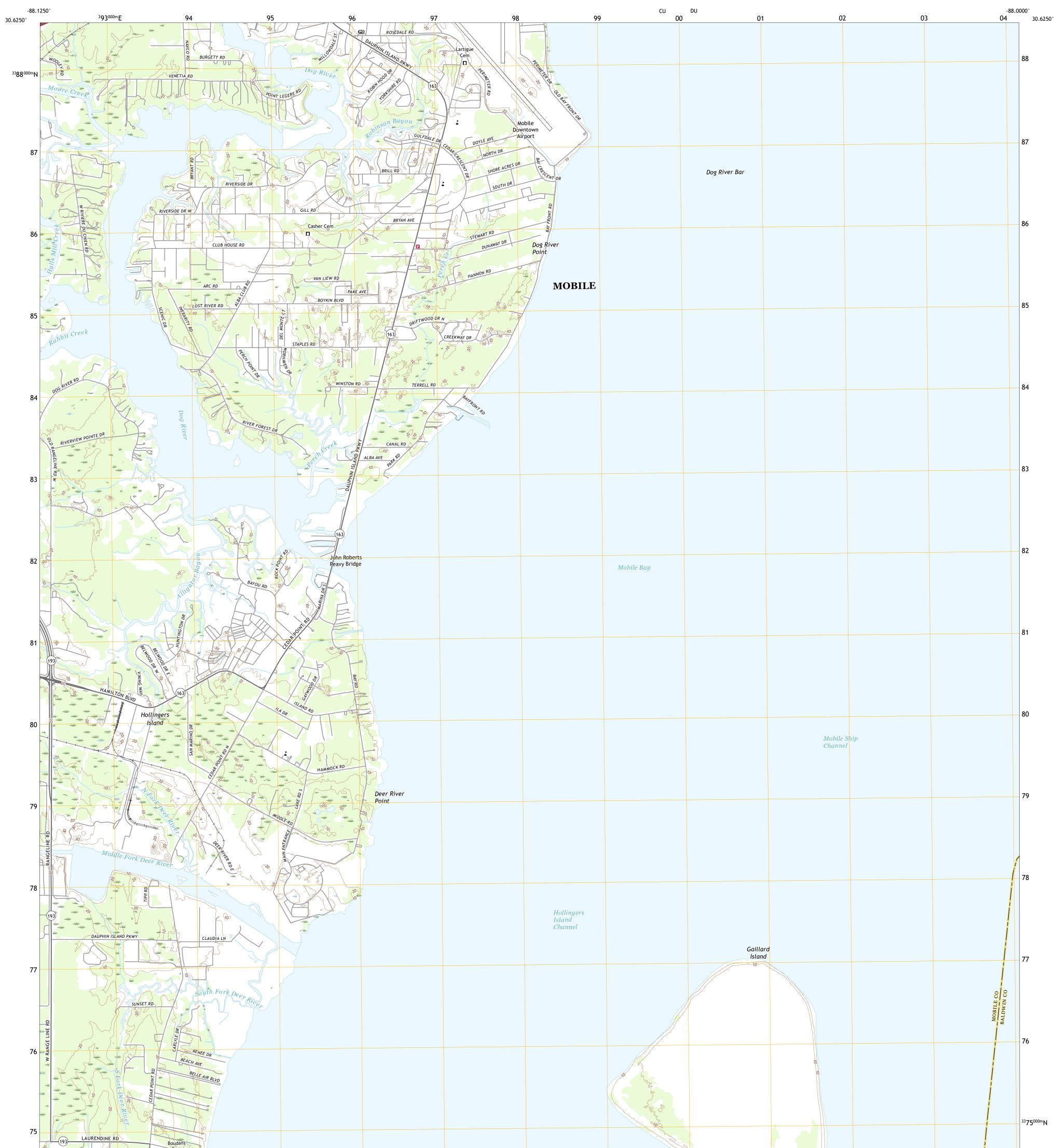



U.S. DEPARTMENT OF THE INTERIOR U.S. GEOLOGICAL SURVEY



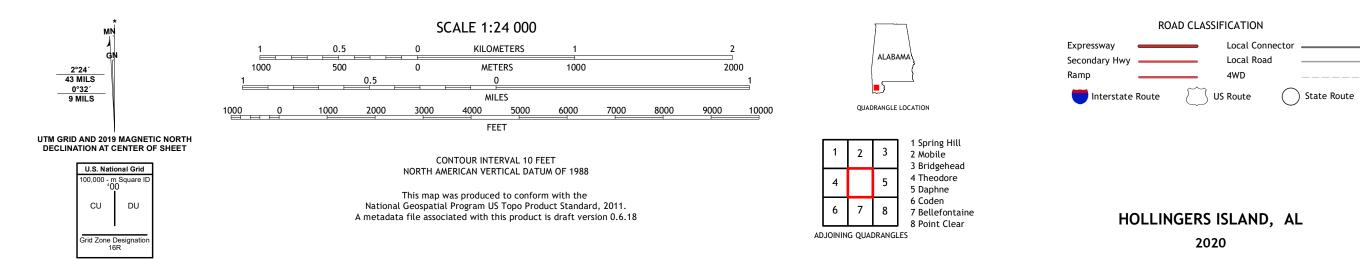
HOLLINGERS ISLAND QUADRANGLE ALABAMA 7.5-MINUTE SERIES





Produced by the United States Geological Survey North American Datum of 1983 (NAD83) World Geodetic System of 1984 (WGS84). Projection and 1 000-meter grid:Universal Transverse Mercator, Zone 16R This map is not a legal document. Boundaries may be generalized for this map scale. Private lands within government reservations may not be shown. Obtain permission before entering private lands.

ImageryNovember2019RoadsU.S.CensusBureau,2017NamesGNIS, 1980 - 2020HydrographyNational Hydrography Dataset,2004 - 2019ContoursNational Elevation Dataset,2016BoundariesMultiple sources; see metadata file2018 - 2019PublicLandSurveySystemBLM,2020WetlandsInventory2002



NSN. 7 6 4 3 0 1 6 3 5 2 2 6 6 NGA REF NO. US GSX24 K 2 0 7 3 8