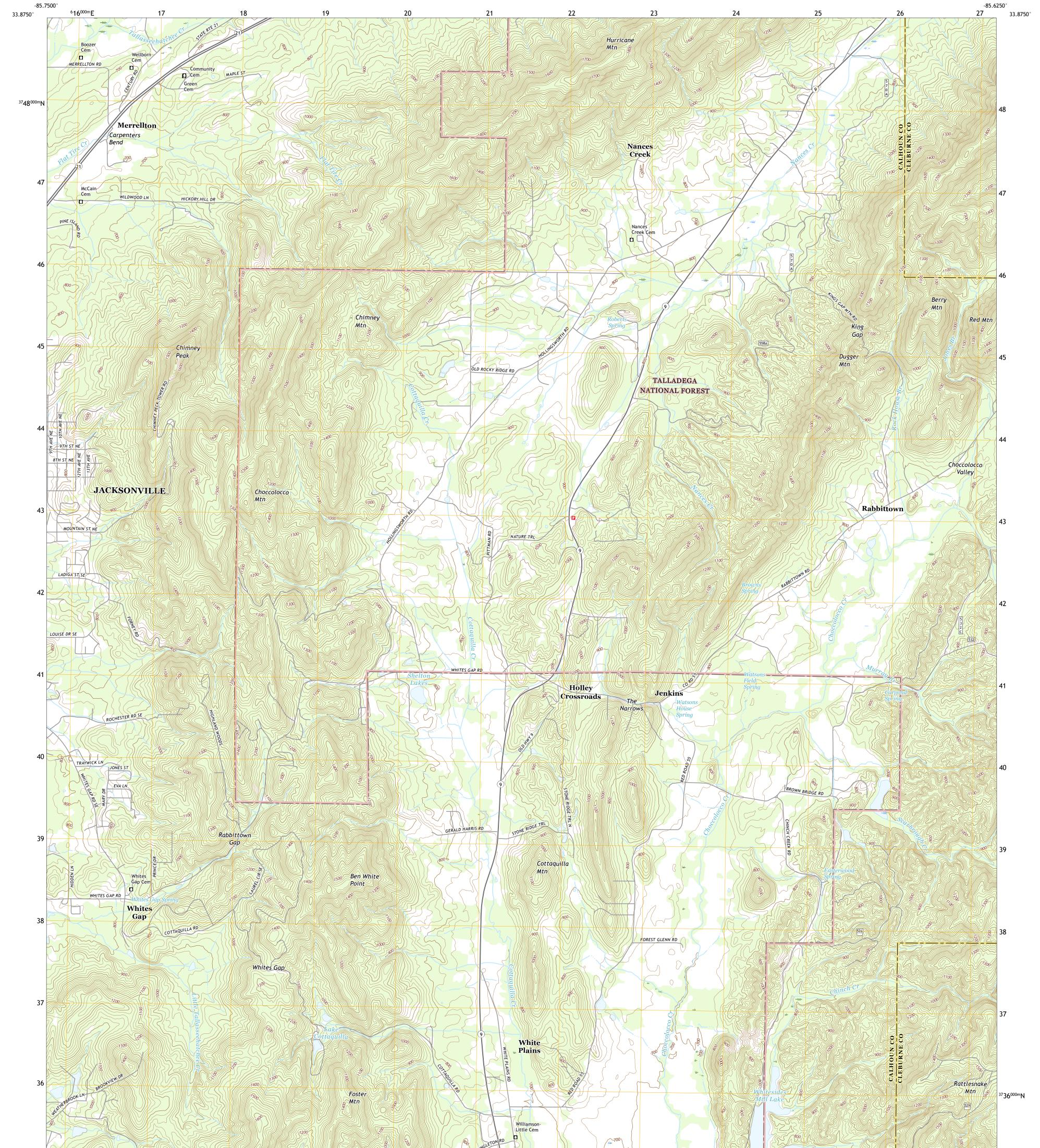


U.S. DEPARTMENT OF THE INTERIOR U.S. GEOLOGICAL SURVEY



USEST SEPARCE USEST SEPARCE

JACKSONVILLE EAST QUADRANGLE ALABAMA 7.5-MINUTE SERIES





Produced by the United States Geological Survey North American Datum of 1983 (NAD83) World Geodetic System of 1984 (WGS84). Projection and 1 000-meter grid:Universal Transverse Mercator, Zone 16S This map is not a legal document. Boundaries may be generalized for this map scale. Private lands within government reservations may not be shown. Obtain permission before entering private lands.

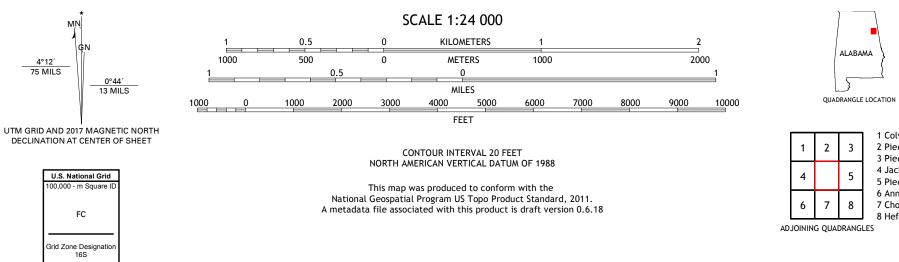
```
.....NAIP, June 2015 - November 2015
Imagery....
Roads.....
```

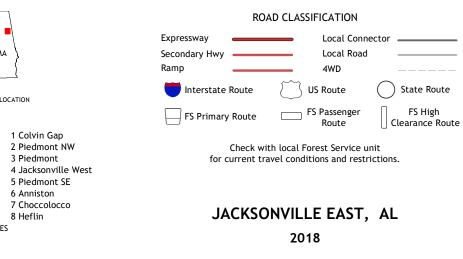
MN

4°12′ 75 MILS

\GN

FC





3 Piedmont

6 Anniston

8 Heflin

NSN. 76430163524K22325