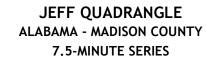
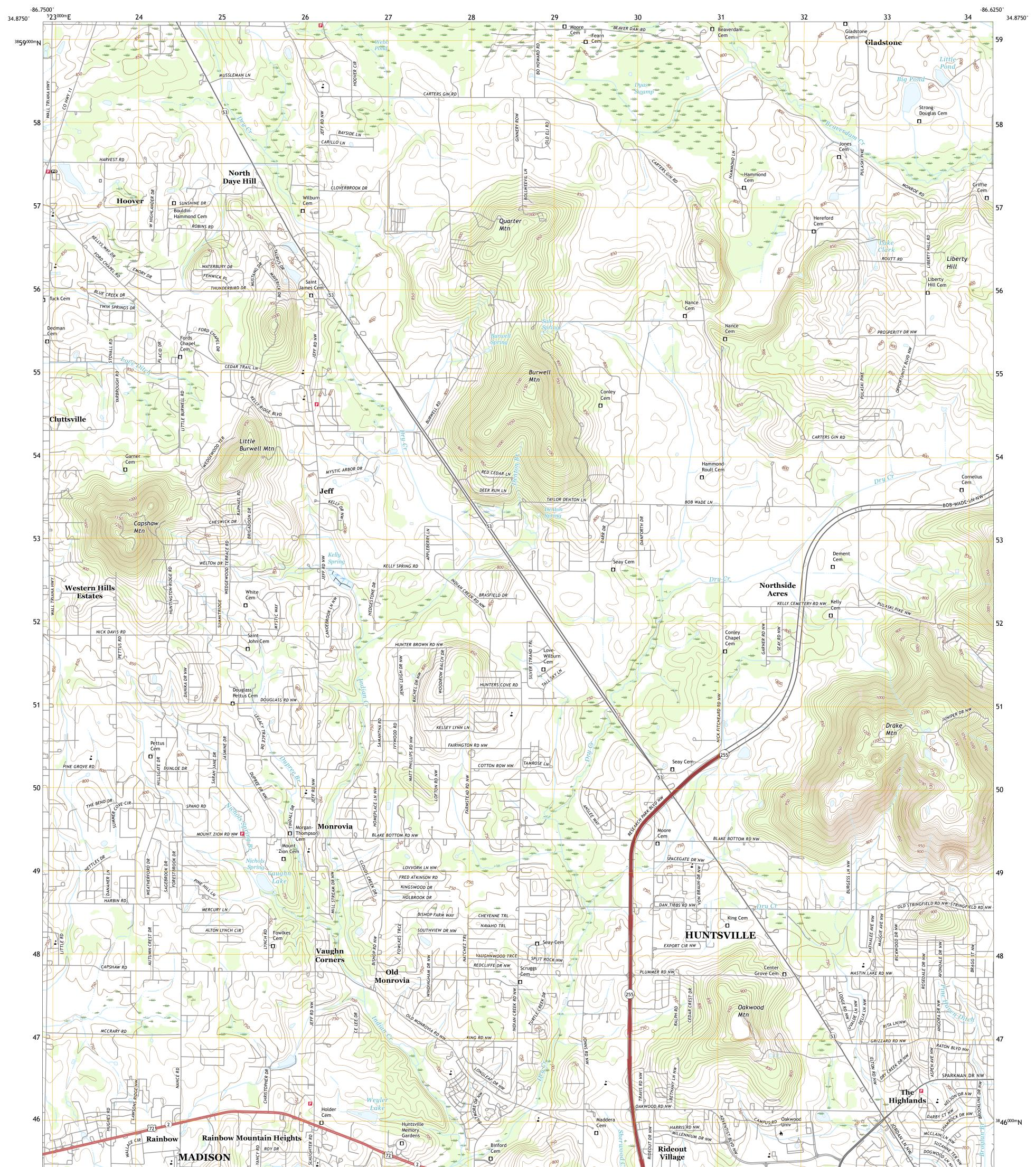


U.S. DEPARTMENT OF THE INTERIOR U.S. GEOLOGICAL SURVEY



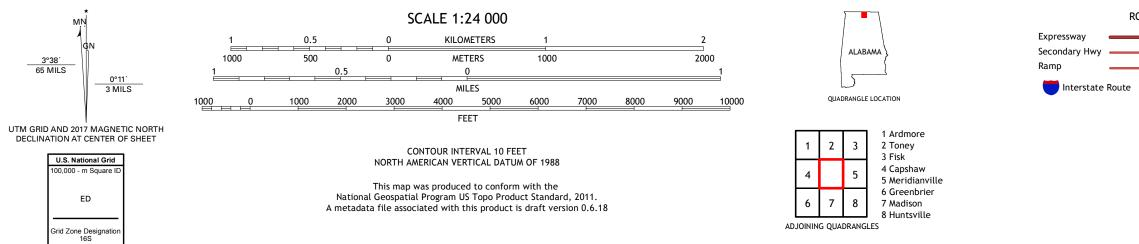






Produced by the United States Geological Survey North American Datum of 1983 (NAD83) World Geodetic System of 1984 (WGS84). Projection and 1 000-meter grid:Universal Transverse Mercator, Zone 16S This map is not a legal document. Boundaries may be generalized for this map scale. Private lands within government reservations may not be shown. Obtain permission before entering private lands.

ImageryNAIP, August 2015 - November 2015RoadsU.S.CensusBureau,2017NamesGNIS, 1980 - 2018HydrographyDataset,2003 - 2017ContoursNationalHydrographyDataset,2004BoundariesMultiplesources;seemetadatafile2014 - 2016PublicLandSurveySystemBLM,2015WetlandsFWSNationalWetlandsInventory1981



ROAD CLASSIFICATION

appressway
condary Hwy
Amp
4WD
Interstate Route
US Route
State Route

JEFF, AL

2018

