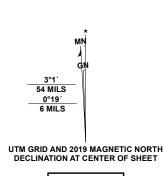


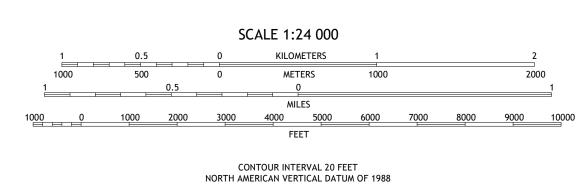
33.2500°

-87.6250°

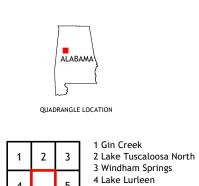


DB

Grid Zone Designation



This map was produced to conform with the National Geospatial Program US Topo Product Standard, 2011. A metadata file associated with this product is draft version 0.6.18



ADJOINING QUADRANGLES

5 Lake Nicol

6 Coker 7 Tuscaloosa

8 Cottondale



453000mE

-87.5000°