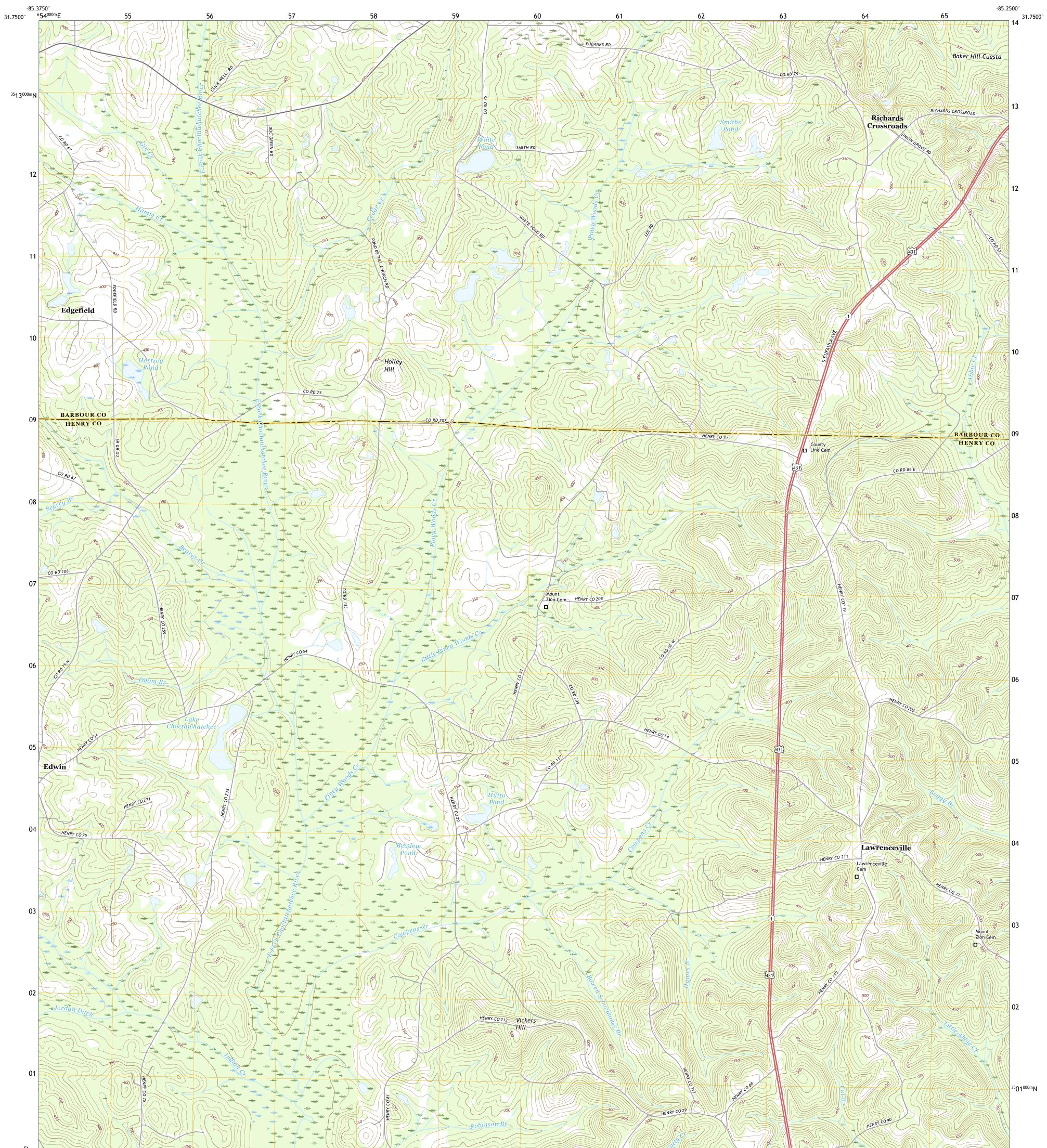



U.S. DEPARTMENT OF THE INTERIOR U.S. GEOLOGICAL SURVEY



LAWRENCEVILLE QUADRANGLE ALABAMA 7.5-MINUTE SERIES





Produced by the United States Geological Survey North American Datum of 1983 (NAD83) World Geodetic System of 1984 (WGS84). Projection and 1 000-meter grid:Universal Transverse Mercator, Zone 16R This map is not a legal document. Boundaries may be generalized for this map scale. Private lands within government reservations may not be shown. Obtain permission before entering private lands.

..........NAIP, September 2015 - November 2015 U.S. Census Bureau, 2017GNIS, 1980 - 2016 onal Hydrography Dataset, 2005 - 2017 ...National Elevation Dataset, 2007 see metadata file 2014 - 2016BLM, 2015 ul Wetlands Inventory 1981 Imagery.... Roads..... Names.....

 Hydrography......GNS, 1960

 Hydrography Dataset, 2005

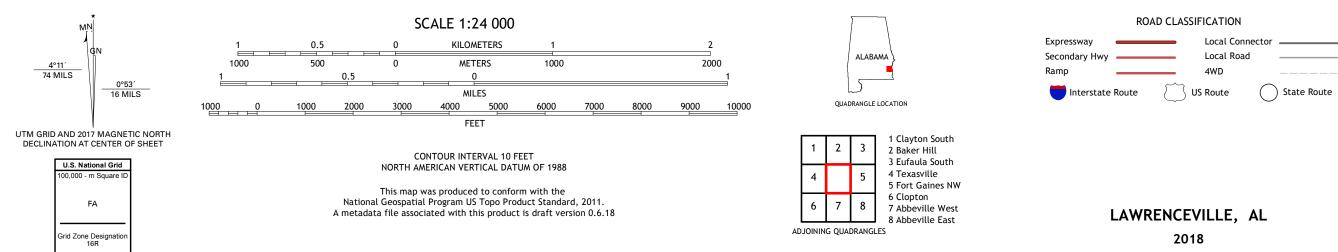
 Contours......National Elevation Dataset,

 Boundaries......Multiple sources; see metadata file 2014

 Public Land Survey System......BLM,

 Wetlands......FWS National Wetlands Inventory

1981



NSN. 7643016352337 NGA REF NO. US GS X 24 K 25158
