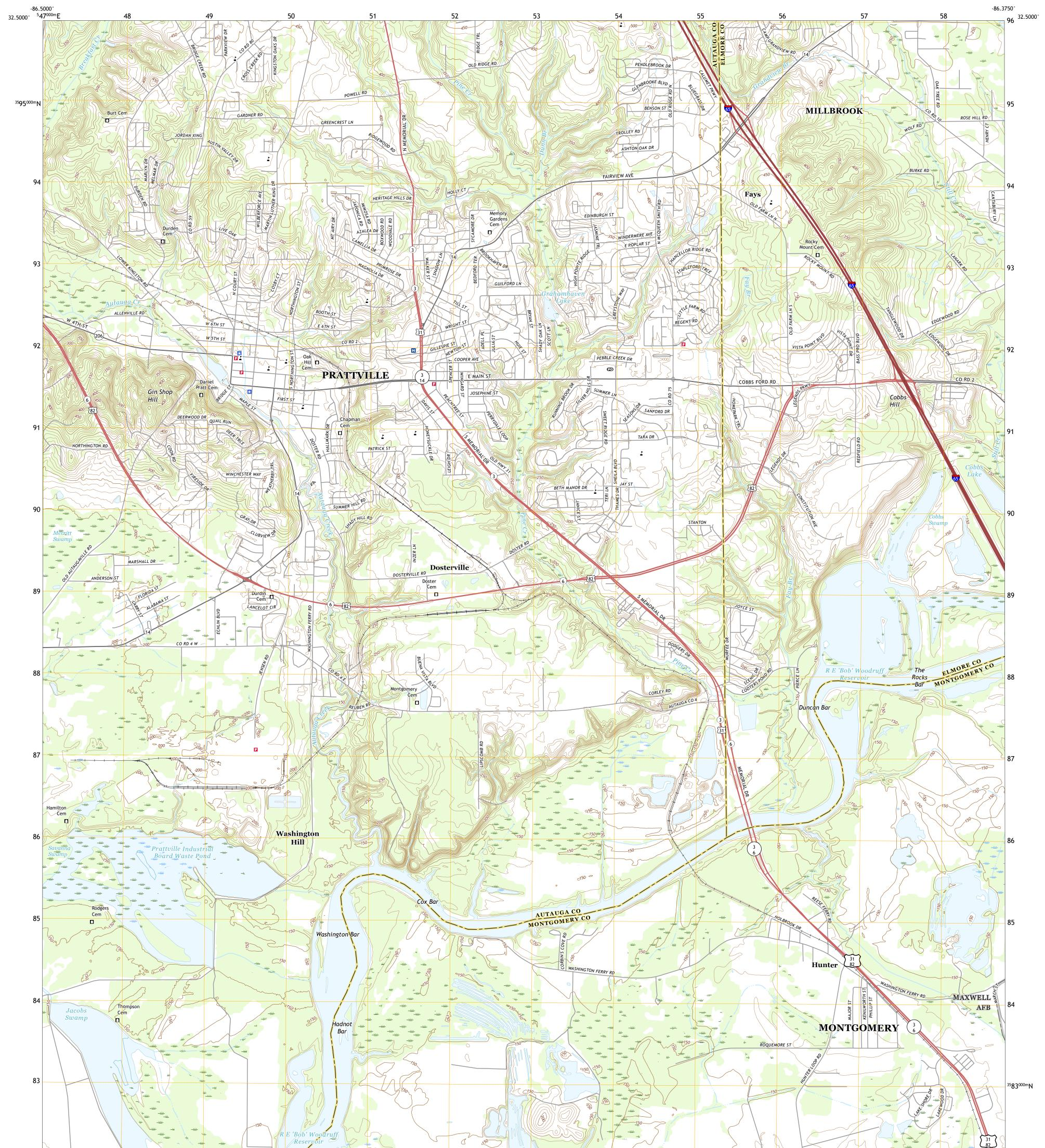
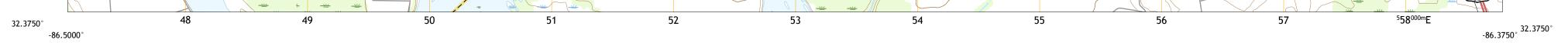


U.S. DEPARTMENT OF THE INTERIOR U.S. GEOLOGICAL SURVEY



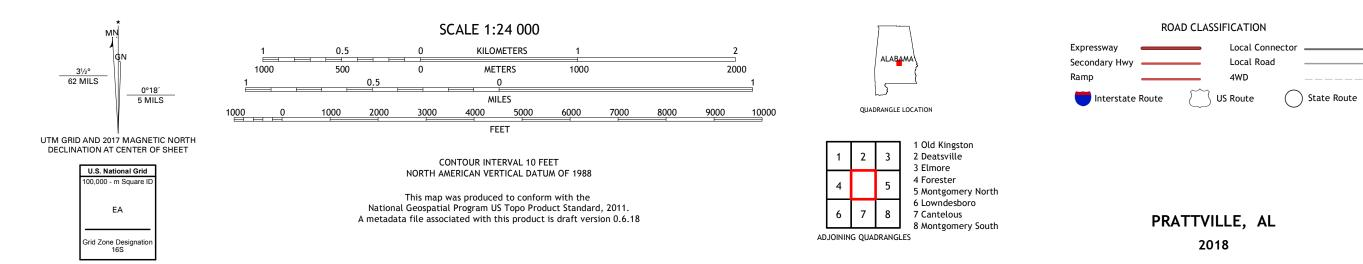
PRATTVILLE QUADRANGLE ALABAMA 7.5-MINUTE SERIES





Produced by the United States Geological Survey North American Datum of 1983 (NAD83) World Geodetic System of 1984 (WGS84). Projection and 1 000-meter grid:Universal Transverse Mercator, Zone 16S This map is not a legal document. Boundaries may be generalized for this map scale. Private lands within government reservations may not be shown. Obtain permission before entering private lands.

ImageryNAIP, June 2015 - November 2015RoadsU.S. CensusBureau, 2017NamesGNIS, 1980 - 2018HydrographyNationalHydrography Dataset, 2003ContoursNational Elevation Dataset, 2015BoundariesMultiple sources; see metadata file 2014 - 2016PublicLandSurveySystemBLM, 2015WetlandsInventory 1981 - 1982



NSN. 7 6 4 3 0 1 6 3 5 2 5 2 3 NGA REF NO. US GS X 2 4 K 3 6 3 5 2