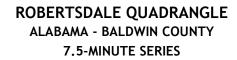
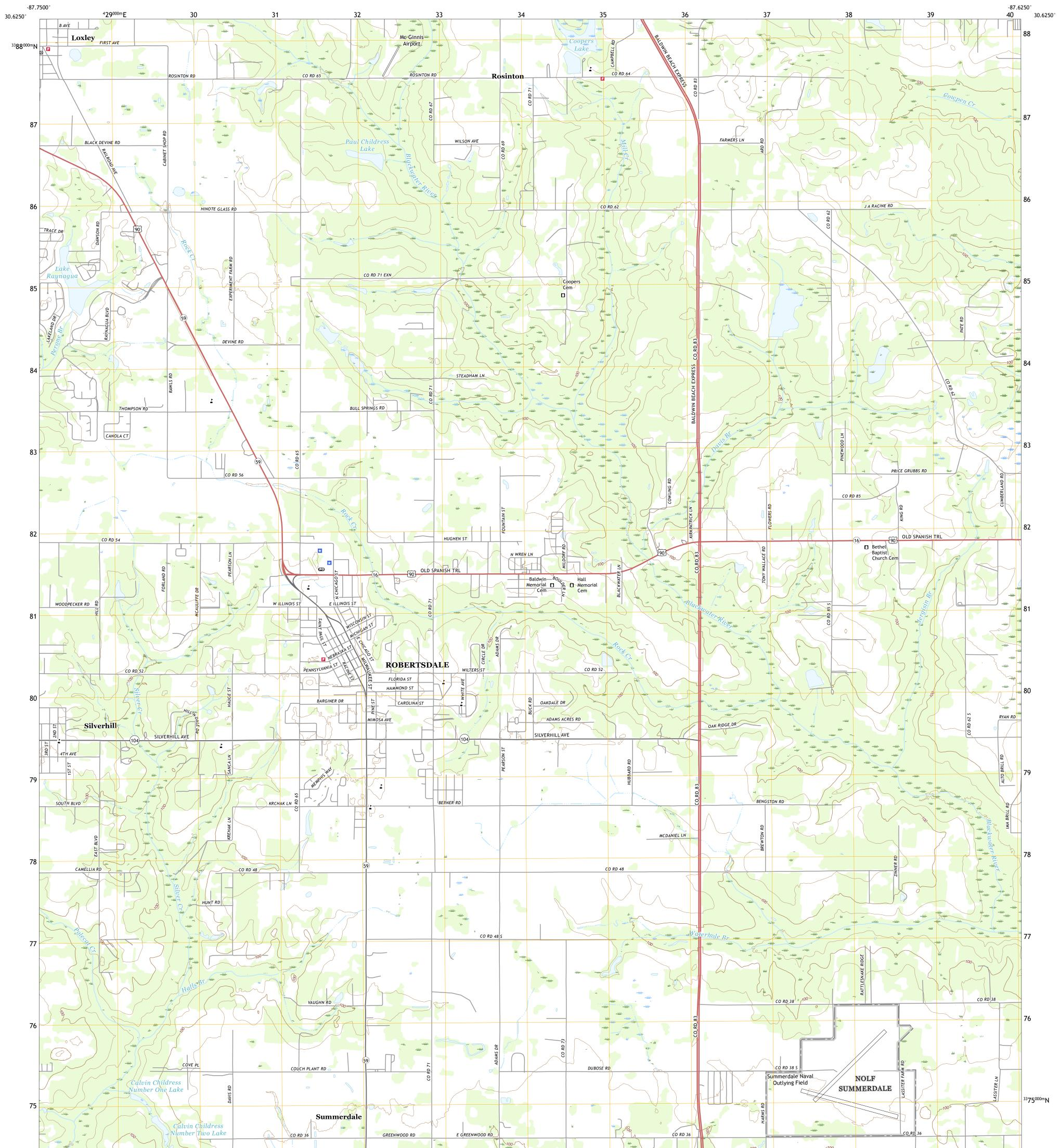


## U.S. DEPARTMENT OF THE INTERIOR U.S. GEOLOGICAL SURVEY



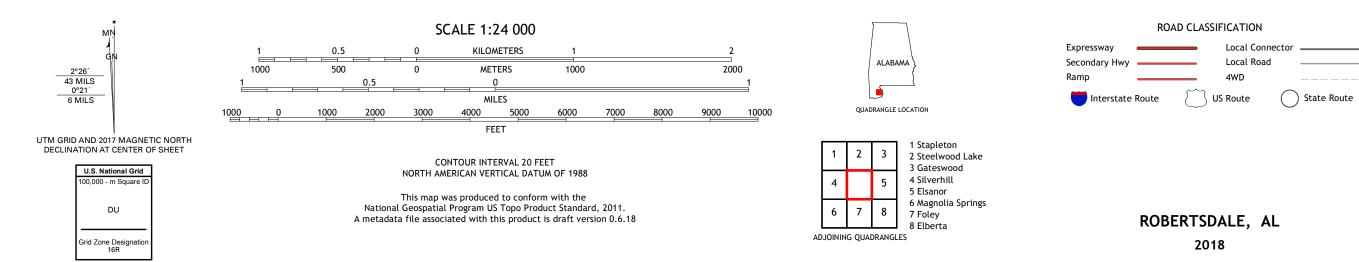






Produced by the United States Geological Survey North American Datum of 1983 (NAD83) World Geodetic System of 1984 (WGS84). Projection and 1 000-meter grid:Universal Transverse Mercator, Zone 16R This map is not a legal document. Boundaries may be generalized for this map scale. Private lands within government reservations may not be shown. Obtain permission before entering private lands.

Imagery.......NAIP, August 2015 - November 2015RoadsU.S. CensusBureau, 2017Names.....GNIS, 1980 - 2018Hydrography.....National Hydrography Dataset, 2002 - 2014Contours.....National Elevation Dataset, 2013Boundaries.....Multiple sources; see metadata file 2014 - 2016Public Land Survey System.....BLM, 2015Wetlands.....FWSNational WetlandsNetlandsInventory2001



NSN. 76430163524K76613