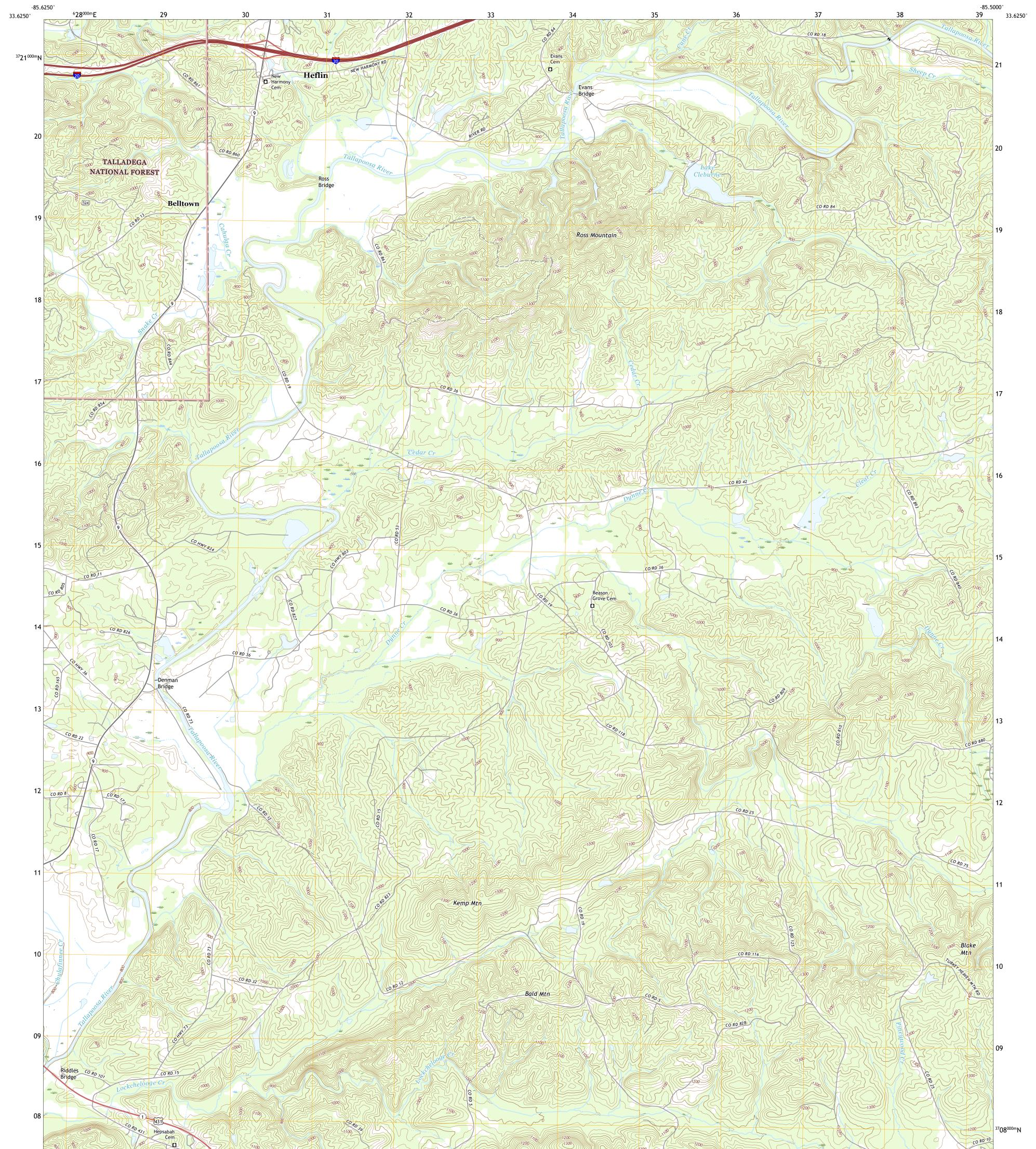


## U.S. DEPARTMENT OF THE INTERIOR U.S. GEOLOGICAL SURVEY



USEST SEPARCE USEST SEPARCE

ROSS MOUNTAIN QUADRANGLE ALABAMA - CLEBURNE COUNTY 7.5-MINUTE SERIES





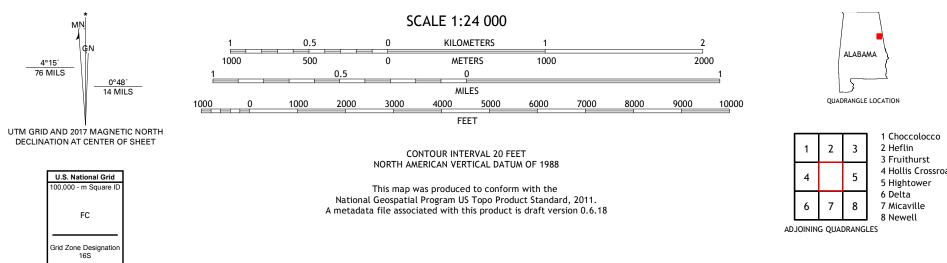
**Produced by the United States Geological Survey** North American Datum of 1983 (NAD83) World Geodetic System of 1984 (WGS84). Projection and 1 000-meter grid:Universal Transverse Mercator, Zone 16S This map is not a legal document. Boundaries may be generalized for this map scale. Private lands within government reservations may not be shown. Obtain permission before entering private lands.

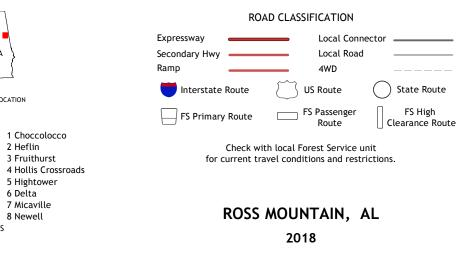
.....NAIP, June 2015 - November 2015 Imagery.... Roads.....  MŅ

4°15′ 76 MILS

ΙĠΝ

FC





## NSN. 76430163724K38667