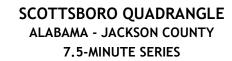
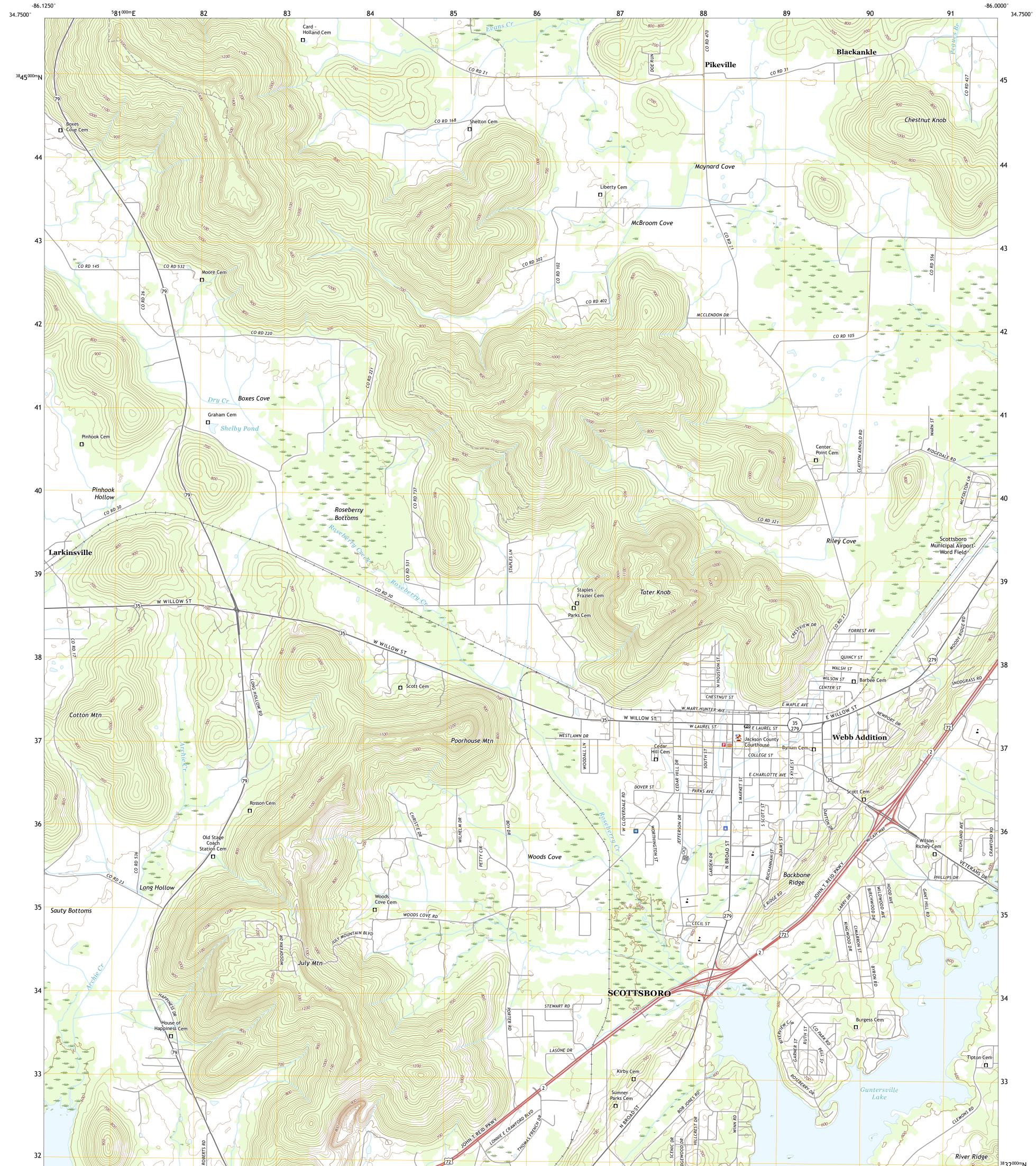
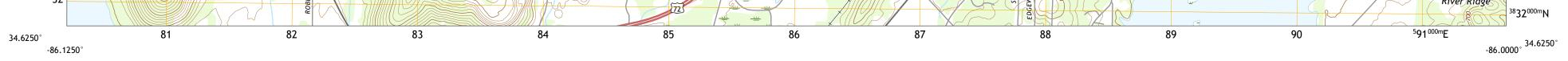


U.S. DEPARTMENT OF THE INTERIOR U.S. GEOLOGICAL SURVEY



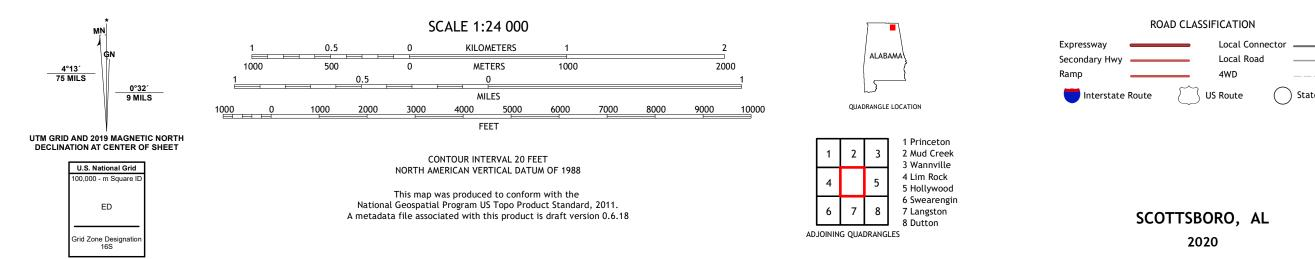






Produced by the United States Geological Survey North American Datum of 1983 (NAD83) World Geodetic System of 1984 (WGS84). Projection and 1 000-meter grid:Universal Transverse Mercator, Zone 16S This map is not a legal document. Boundaries may be generalized for this map scale. Private lands within government reservations may not be shown. Obtain permission before entering private lands.

Imagery.... Roads..... ...NAIP, September 2019 - October 2019 Public Land Survey System..... Wetlands......FWS Nation National Wetlands Wetlands..... Inventory 1981



NSN. 7 6 4 3 0 1 6 3 5 2 5 7 1 NGA REF NO. US GS X 2 4 K 4 0 3 1 5

State Route