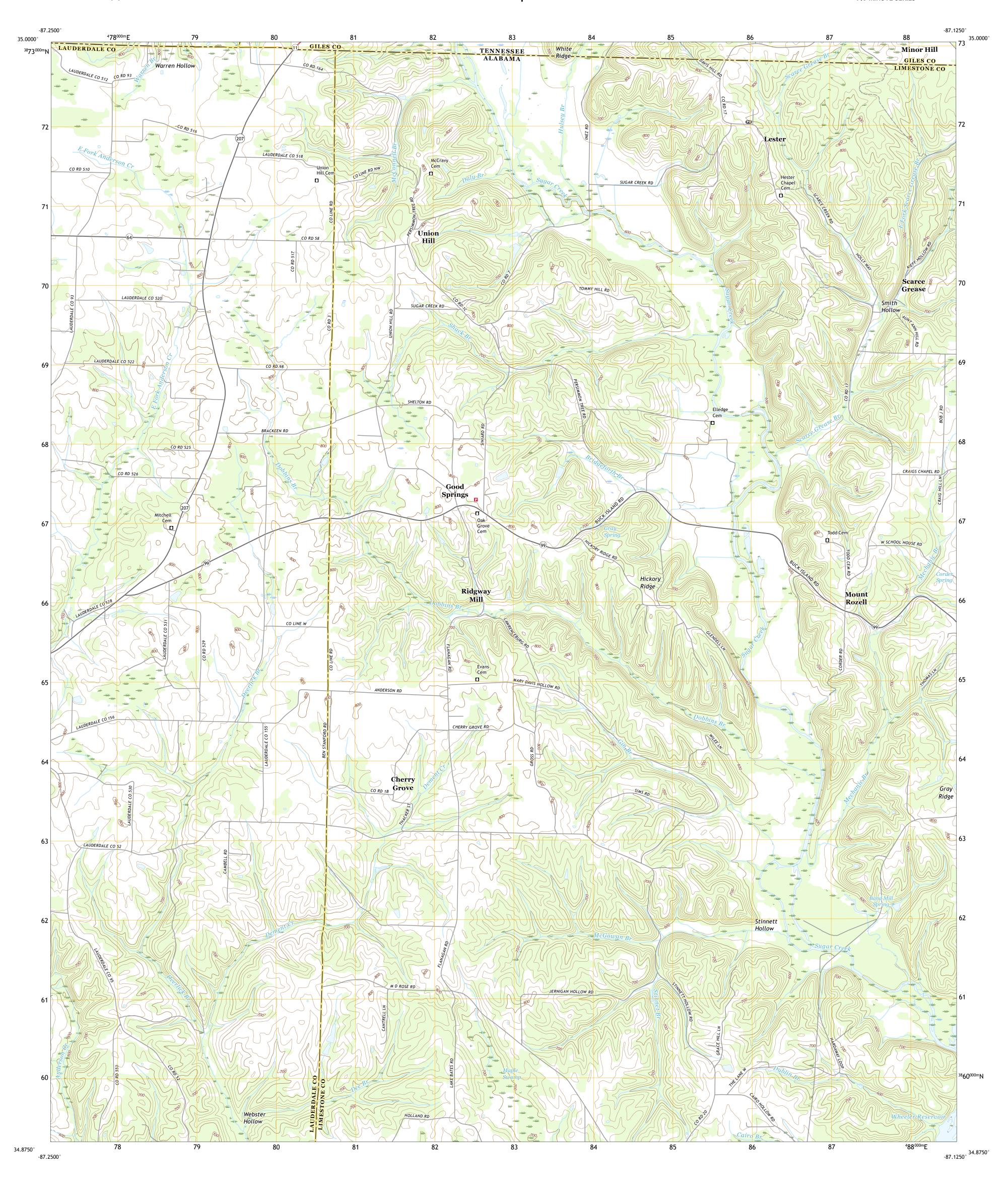

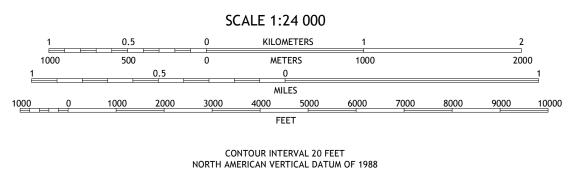
U.S. DEPARTMENT OF THE INTERIOR
U.S. GEOLOGICAL SURVEY





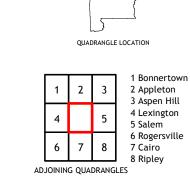


Grid Zone Designation 16S



This map was produced to conform with the National Geospatial Program US Topo Product Standard, 2011.

A metadata file associated with this product is draft version 0.6.18



ALABAMA

Secondary Hwy -

Interstate Route

ROAD CLASSIFICATION

US Route

Local Connector ————

State Route

Local Road

4WD