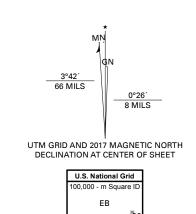


32.5000°

-86.2500°

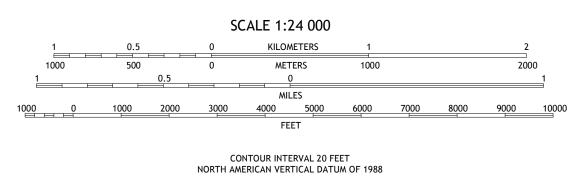


EA

Grid Zone Designation 16S

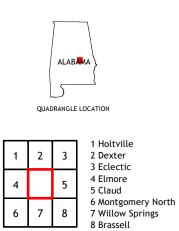
75

73

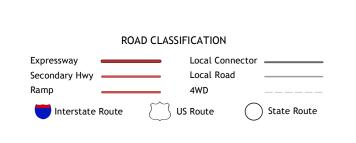


This map was produced to conform with the National Geospatial Program US Topo Product Standard, 2011. A metadata file associated with this product is draft version 0.6.18

77



ADJOINING QUADRANGLES



⁵82^{000m}E

-86.1250° 32.5000°