




National

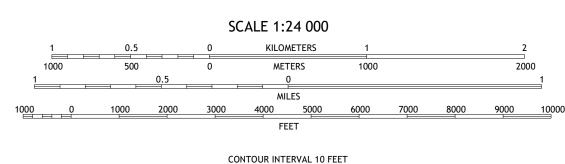
Contours...... Boundaries.....

Public Land Survey System......
Wetlands......FWS Nations



WU

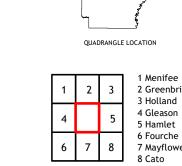
Grid Zone Designati 15S



NORTH AMERICAN VERTICAL DATUM OF 1988

This map was produced to conform with the National Geospatial Program US Topo Product Standard, 2011.

A metadata file associated with this product is draft version 0.6.18



ADJOINING QUADRANGLES

ARKANSAS

ROAD CLASSIFICATION

US Route

Secondary Hwy

Interstate Route

Local Road

State Route

4WD