



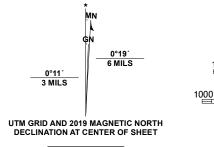
Produced by the United States Geological Survey

generalized for this map scale. Private lands within government reservations may not be shown. Obtain permission before

North American Datum of 1983 (NAD83) World Geodetic System of 1984 (WGS84). Projection and 1 000-meter grid:Universal Transverse Mercator, Zone 15S

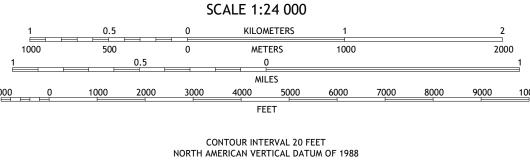
This map is not a legal document. Boundaries may be

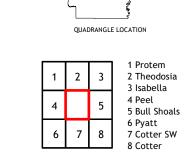
entering private lands.



WA

Grid Zone Designati 15S





Secondary Hwy

Interstate Route

ROAD CLASSIFICATION

US Route

Local Connector ——

State Route

Local Road

4WD