


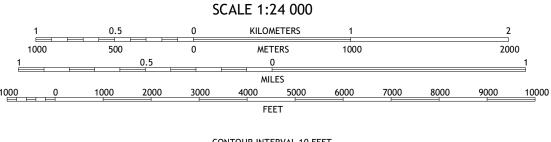
Produced by the United States Geological Survey North American Datum of 1983 (NAD83) World Geodetic System of 1984 (WGS84). Projection and 1 000-meter grid:Universal Transverse Mercator, Zone 15S This map is not a legal document. Boundaries may be generalized for this map scale. Private lands within government reservations may not be shown. Obtain permission before entering private lands. ...........NAIP, September 2017 - November 2017 U.S. Census Bureau, 2016 - 2017 .......GNIS, 1980 - 2020 Imagery... Roads..... Names.... ......National Hydrography Dataset, 1899 ......National Elevation Dataset,
.....Multiple sources; see metadata file 2018 -Hydrography..... Contours...... Boundaries..... Public Land Survey System.....
Wetlands......FWS Nations National

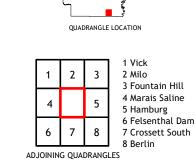


WS

Grid Zone Designati 15S

XS





ARKANSAS

ROAD CLASSIFICATION

US Route

Secondary Hwy

Interstate Route

Local Road

4WD