


33.1250°

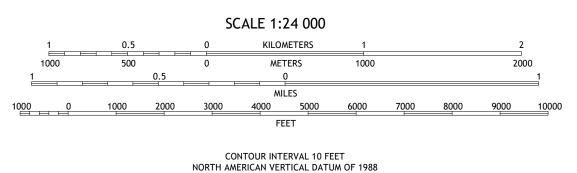
-92.7500°



WS

Grid Zone Designati 15S

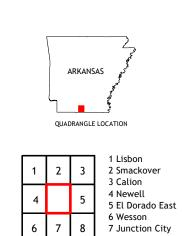
27



This map was produced to conform with the National Geospatial Program US Topo Product Standard, 2011.

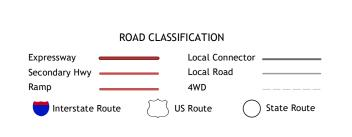
A metadata file associated with this product is draft version 0.6.18

29



ADJOINING QUADRANGLES

8 Lockhart



⁵34^{000m}E

-92.6250° 33.1250°