

93°45'

Produced by the United States Geological Survey North American Datum of 1983 (NAD83) World Geodetic System of 1984 (WGS84). Projection and 1 000-meter grid: Universal Transverse Mercator, Zone 15S 10 000-foot ticks: Arkansas Coordinate System of 1983 (north zone)

<u>1° 16′</u> 23 MILS

0° 24' 7 MILS

UTM GRID AND 2017 MAGNETIC NORTH DECLINATION AT CENTER OF SHEET

U.S. National Grid

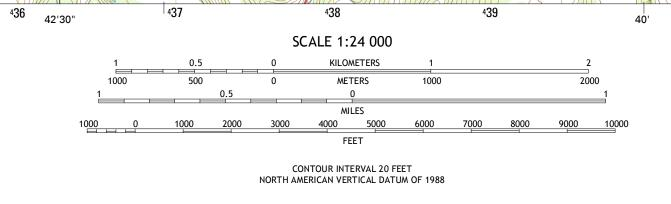
100,000-m Square ID

Grid Zone Designation 15S

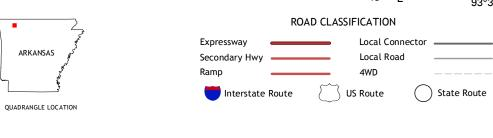
<u>____</u>40₀₀

This map is not a legal document. Boundaries may be generalized for this map scale. Private lands within government reservations may not be shown. Obtain permission before entering private lands.

Roads U.S. Census Bureau, 2015 - 2016
NamesGNIS, 2016
HydrographyNational Hydrography Dataset, 2015
ContoursNational Elevation Dataset, 1999
BoundariesMultiple sources; see metadata file 1972 - 2016
Public Land Survey SystemBLM, 2015
WetlandsFWS National Wetlands Inventory 1977 - 2014

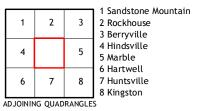


This map was produced to conform with the National Geospatial Program US Topo Product Standard, 2011. A metadata file associated with this product is draft version 0.6.19



FORUM, AR

2017



ARKANSAS

NSN. 7643016352997