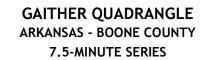
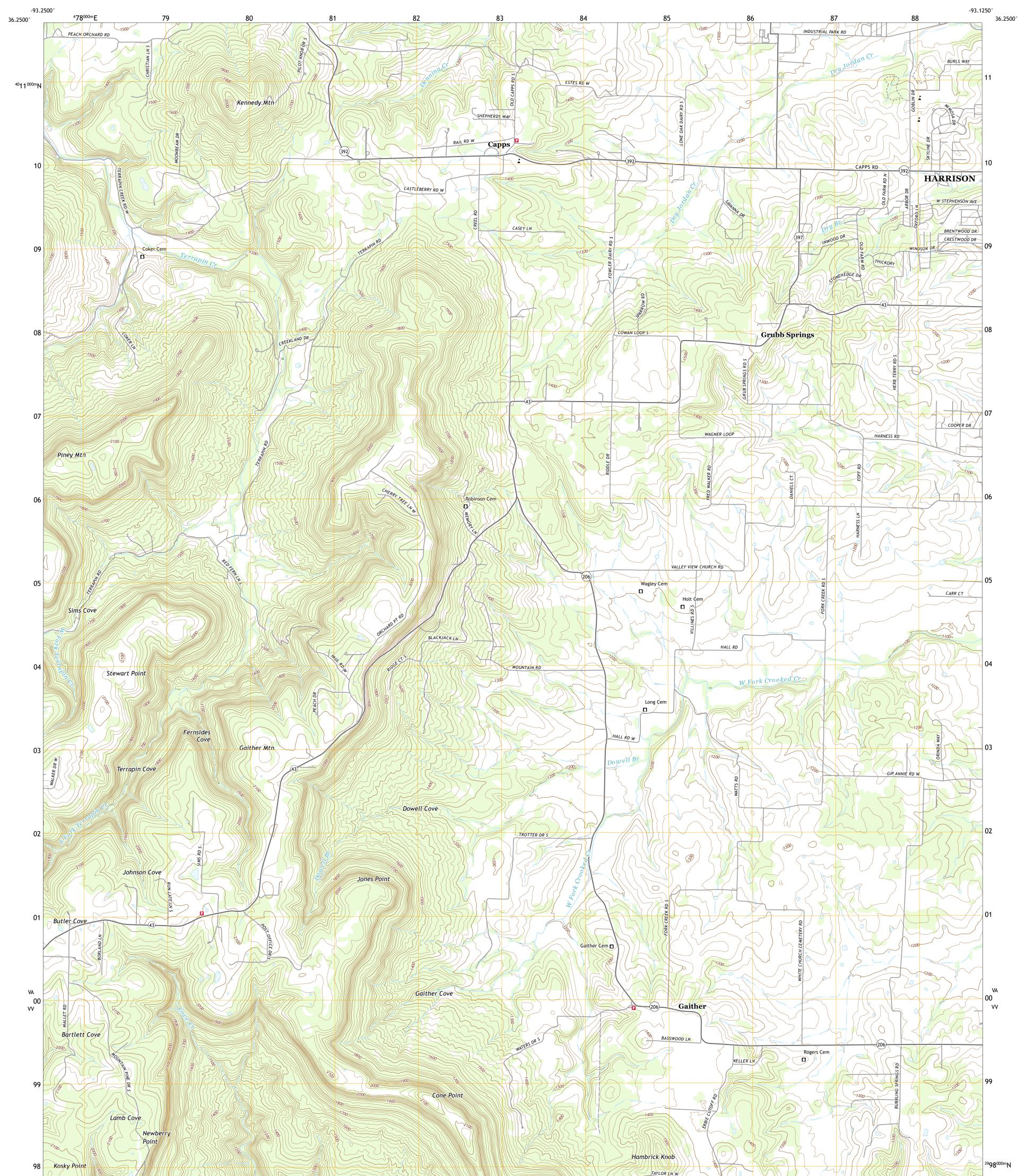



U.S. DEPARTMENT OF THE INTERIOR U.S. GEOLOGICAL SURVEY



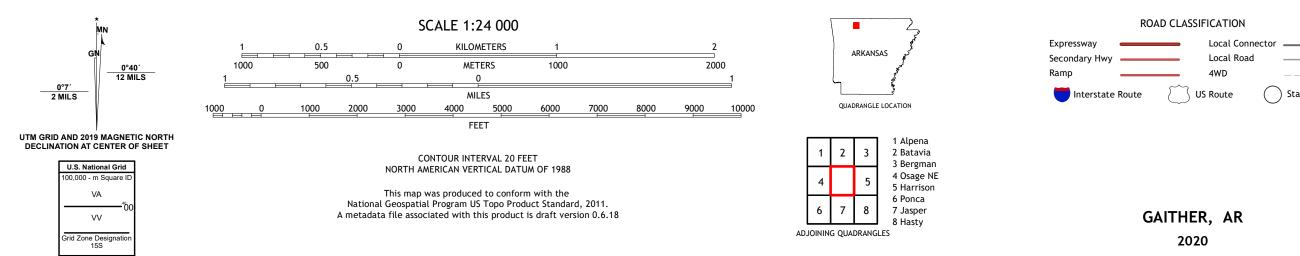






Produced by the United States Geological Survey North American Datum of 1983 (NAD83) World Geodetic System of 1984 (WGS84). Projection and 1 000-meter grid:Universal Transverse Mercator, Zone 155 This map is not a legal document. Boundaries may be generalized for this map scale. Private lands within government reservations may not be shown. Obtain permission before entering private lands.

Imagery.... Roads..... Names.....NAIP, September 2017 - November 2017 U.S. Census Bureau, 2017GNIS, 1980 - 2020 National Hydrography Dataset, 1899 -.....National Elevation Dataset, Multiple sources; see metadata file 2018 -2019 2018 2019 2019 2018 Hydrography..... Contours...... Boundaries..... ...BLM, 1985 Wetlands.....



State Route