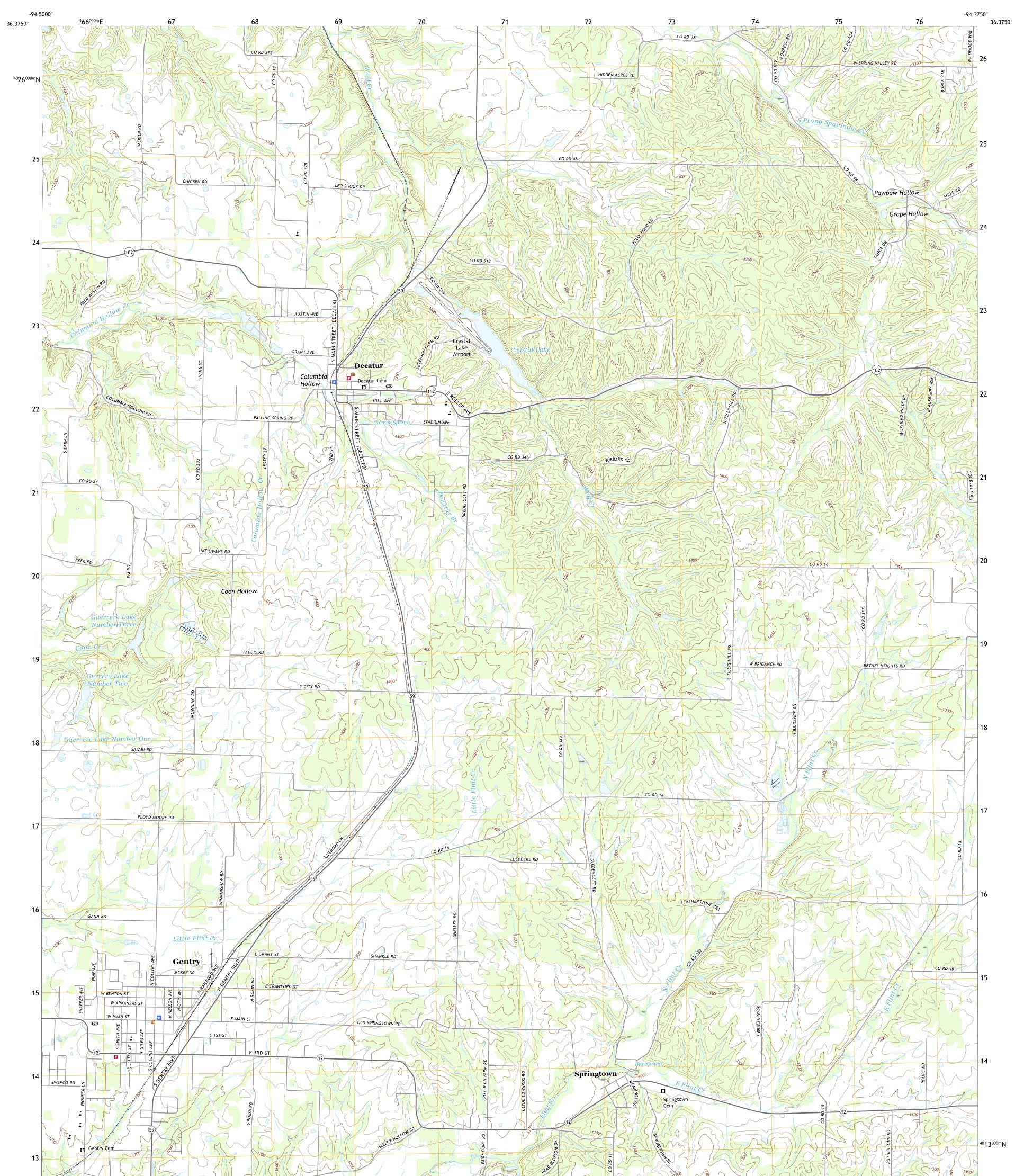



## U.S. DEPARTMENT OF THE INTERIOR U.S. GEOLOGICAL SURVEY



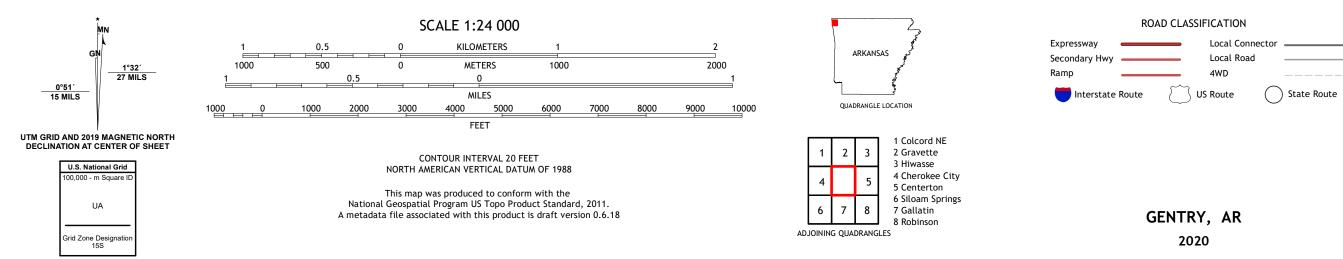
GENTRY QUADRANGLE ARKANSAS - BENTON COUNTY 7.5-MINUTE SERIES





Produced by the United States Geological Survey North American Datum of 1983 (NAD83) World Geodetic System of 1984 (WGS84). Projection and 1 000-meter grid:Universal Transverse Mercator, Zone 155 This map is not a legal document. Boundaries may be generalized for this map scale. Private lands within government reservations may not be shown. Obtain permission before entering private lands.

Imagery.... Roads..... Names..... ......NAIP, September 2017 - November 2017 U.S. Census Bureau, 2017 .....GNIS, 1980 - 2020 ......National Hydrography Dataset, 1899 -......National Elevation Dataset, ......Multiple sources; see metadata file 2018 -Surrow System 2019 2017 2019 2019 2018 Hydrography..... Contours...... Boundaries..... Public Land Survey System..... Wetlands......FWS Nationa ...BLM, National Wetlands 1980 Wetlands..... Inventory



\_\_\_\_